Extra copy

BEFORE THE KHYBER PAKHTUNKHWA,SERVICE TRIBUNAL BENCH, ABBOTTABAD

SERVICE APPEAL NO. No. 3991 Of 2021

Mr. Abdul Ghani, Forest Guard Daur Watershed Division, Sherwan Watershed Range, Abbottabad......Appellant

Versus

Government of Khyber Pakhtunkhwa, Environment Department Respondents

<u>INDEX</u>

S.No.	Description of documents	Annex:	Page No.
1.	Dfo, Daur Watershed Division, Abbottabad letter No.1868/DWS dated 26.04.2018	l (a)	1-3
2.	Responsibilities of Forest Guard as provided in Forest Manual (Volume-II)	l (b)	5-9
2.	Range Forest Officer, Sherwan Watershed Range letter No. 11/ROS dated 18.07.2018	ll	11
3.	CF, Watershed, Abbottabad endorsement No.2376-79/E dated 09.11.2018 wherein Enquiry Committee was constituted/ as well as charge sheet served upon the appellant	111	13-21
4	Reply to the charge sheet dated 07.12.2018	IV	23-25
<u>5.</u>	Enquiry Committee letter No.1153-55/KWM dated 25.02.2019 wherein the appellant was called for personal hearing.	V	27
6.	Crossed Examination of appellant by the Enquiry Committee	VI	29-31
7.	Findings submitted by Enquiry committee to CF, Watershed vide letter No.113/KWM dated 18.07.2019.	VII	33-39
8.	Show cause notice served upon the appellant vide CF, Watershed Management Circle, Abbottabad letter No.1580/E-F dated 04.09.2019	VIII	41
9.	Reply to the show cause notice furnished by the appellant dated 23.09.2019	IX	43-45
10.	CF, Watershed, Management Circle Abbottabad office order No.18 dated 19.03.2020 under which penalty web imposed upon the accused.	X	47-51
11.	1 st Monitoring/Evaluation Report carried out by PMU	XI	53-65
12.	2 nd Monitoring/Evaluation Report carried out by PMU	XII	67-69
13.	Appeal preferred by appellant dated 29.06.2020 before CCF-II against office order No.18 dated 19.03.2020.	Xill	71-73
14.	Rejection of appeal by the CCF-II vide his letter		75
15.	Muster roll of plantation area/watch and ward	XV	77-91

Divisional Forest Officer Daur Watershed Division Albottabad

2011



BEFORE THE KHYBER PAKHTUNKHWA, SERVICE TRIBUNAL, BENCH, ABBOTTABAD

SERVICE APPEAL NO. No. 3991 Of 2020

MrAbdul Ghani, Forest Guard Daur Watershed Division, Sherwan Watershed Range, Abbottabad.....Appellant

Versus

Government of Khyber Pakhtunkhwa, Environment Department...... Respondents

AFFIDAVIT

I, do hereby solemnly affirm and declare on oath that the contents of written reply in the appeal alongwith annexure is correct to the best of my knowledge and record and nothing has been concealed from the Honorable Tribunal.

Riller Divisional Forest Officer Dawr Watershed Division Abbettabad

Dated //Oct/2021

Before the Khyber Pakhtunkhwa, Service Tribunal, Bench Abbottabad

Appeal No.3991 of 2021

Mr. Abdul Ghani Forest Guard, Daur Watershed Division, Sherwan Watershed Range, Abbottabad

(Appellant)

Versus

- 1. Government of Khyber Pakhtunkhwa through Secretary Forestry,
- Environment and Wildlife Department, Peshawar.
- 2. Chief Conservator of Forests, Peshawar
- 3. Conservator of Forests, Watershed Management Circle, Abbottabad
- 4. Divisional Fores: Officer, Daur Watershed Division, Abbottabad
- 5. Budget and Accounts Officer, Environment Department, Government of Khyber Pakhtunkhwa, Peshawar.
- 6. Range Officer, Sherwan, Abbottabad

(Respondents)

Subject: REPLY/PARAWISE COMMENTS ON BEHALF OF RESPONDENTS

Respectfully sheweth

Parawise comments on behalf of Respondents are as under:

Preliminary objections

- 1. The appellant has no cause of action.
- 2. That the appellant has no locus standi to file the instant appeal.
- 3. That the instant appeal is bad for non-joinder and mis-joinder of proper and necessary parties,
- 4. That the appellant is estopped by his own conduct to file the instant petition.
- 5. That the appeal is against the law/procedure and barred by limitation.
- 6. That the instant appeal is not maintainable in its present form.

Facts of the case

- 1. It is correct that the appellant was appointed as Forest Guard in respondent department but he failed to fulfill his obligations/responsibilities as provided in Forest Manual (Volume-II). (Annexure- I (a).
- 2. In reply, it is stated that the DFO, Daur Watershed Abbottabad (Respondent No.4) inspected some afforestation areas of Sherwan Watershed Rame on 25.4.2018 and called explanation of the then Incharge Range Officer, Sherwan Watershed Range vide his letter No.1868/DWS dated 26.4.2018 (Annexure-I (b)) on account of miserable condition of plantation areas.

Besides, the Respondent No.4 also inspected Sherwan Watershed Range on 13.6.2018, 06.07.2018, 07.07.2018, 12.07.2018, 17.07.2018 and 22.07.2018 and noticed that no improvement has been done inspite of his directives issued during April, 2018. Therefore, Range Officer, Sherwan vide his letter NO.11/ROS dated 18.7.2018 (Annexure-II) reported the behavior of the appellant regarding mismanagement of his activities and asked for taking action against him.

- 3. During the course of inspection of Talhar and Sando Gali afforestation area of Sherwan Watershed Range by the then DFO, Daur Watershed Division, Abbottabad (Respondent No.4), it has been found that plantation of 81 and 30 hectares respectively has been carried out under Billion Tree Afforestation Project was not in professional manner and was charged in Muster rolls. The plantation and maintenance was showing feeble condition besides reflecting highly irresponsible attitude of said plantation area as well as maintenance activities. Therefore, the matter was reported to Respondent No.3 for taking legal action against the appellant as per provision of Efficiency and Discipline Rules, 2011.
- Respondent No.3 being "Authority" in the instant case constituted an Enquiry Committee vide No.2376-79/E dated 09.11.2018 (<u>Annexure-III</u>) to conduct enquiry in accordance with provision of rules.
 <u>However, Letter No.8309 dated 7.6.2018 mentioned in the appeal does not relate to Talhar and Sando-gali plantation area.</u>
- 5. Correct. The appellant was charge sheeted vide No.2376-79/E dated 09.11.2018 (<u>Annexure-III above</u>) and memo of allegations was served upon him. The appellant submitted his reply to the charge sheet dated 17.12.2018 (<u>Annexure-IV</u>). On receipt of reply to the charge sheet, the appellant was called for personal hearing by the Enquiry Committee vide his letter No.1173-55/KWM dated 25.02.2019 (<u>Annexure-V</u>) and also gave him opportunity of crossed examination (<u>Annexure-VI</u>).
- 6. After detail enquiry, the Enquiry committee submitted his findings to the (Respondent No.3) Conservator of Forests, Watershed Management Circle vide his letter No.113/KWM dated 18.07.2019 (Annexure-VII) and held the accused guilty of the charges of in-efficiency, misconduct and corruption, besides recommendation of <u>55 hectares shortfall</u> of Talhar

afforestation area. Letter No.1051/BWS dated 03.05.2019 quoted by the appellant does not relate with the instant case.

Correct. On receipt of Enquiry report, the appellant was served with show cause notice vide (Respondent No.3) CF, Watershed Management Circle letter No.1580/E-F dated 04.09.2019 (<u>Annexure-VIII</u>) for misconduct, inefficiency and corruption with the direction to submit his reply within a week time. In response, the appellant submitted his reply to the show cause notice dated 23.09.2019 (Annexure-IX) which was found unsatisfactory. <u>Annexure-E and F annexed by the appellant with the appeal does not relate with the instant case</u>.

Correct. The Enquiry Committee assessed the loss of Government money amounting to Rs.10,89,167/- on account of 55 hectares shortfalls of both Talhar and Sanuo-gali afforestation area. It was basic responsibility of Incharge, Range Forest Officer and Incharge Forest Guard of said plantation area to maintain the plantation area as per provision of PC-I, which they failed to do so and the loss sustained to the Government amounting to Rs.10,89,167/- was equally divided/ imposed upon them. Therefore, the Respondent No. 3 in the capacity of "Authority" in the instant case under section 2 © of Efficiency and Discipline Rules, 2011 imposed one half of the total recoverable amount worth Rs. 5,44,584/- on the appellant vide office order No.18 dated 19.03.2020 (Annexure-X).

The Monitoring/ Evaluations were also carried out by the Project Monitoring Unit (PMU) during <u>September</u>, 2018 and <u>April</u>, 2019 (<u>Annexure-XI and XII</u>), the status of monitoring reports is tabulated as under:

Name of area Talhar	Area	1 st Monitor	ing	Diff:	2 nd Monitor	ring	Net Diff:
	charged (Ha)	Area measured (Ha)	Survival % age	(Ha)	Area measured (Ha)	Survival % age	(Ha)
Talhar	81	25.98	20.10%	55.02	81	54-59%	55.02
Talhar Sando- gali Sub	30	24.35 0%	5.65	-	-	5.65	
Sub Total	111	50.33		60.67			60.67

Status as per 1st and 2nd Monitoring reports

The areas have been checked with the paid vouchers and it has been observed that the said activities have been done the appellant being

8.

7.



Incharge of the said area. The original position according to Muster rolls and amount charged is as under:

Status as per vouchers


S #	Name of area	Area charged	Area measured by Monitoring Team	Diff:	5% concession according to provision of PC-I	Net Diff:	Amount recoverable	Remarks
1	Talhar	81	25.98	55.02	4.05	50.97	1007167	Relates to Shabir RFO and Abdul Ghani, FG
2	Sando gali	30	24.35	5.65	1.50	4.15	82000	Relates to Shabir RFO and Abdul Ghani, FG
		Total:				55.12	1089167	

The (Responded No.3) Conservator of Forests, Watershed Management Project, Abbottabad after going through all relevant record, in the capacity of "Authority" in the instant case under section 2 © of Efficiency and Discipline Rules, 2011 <u>imposed one half of the total recoverable</u> <u>amount worth Rs. 5,44,584/-</u> on the appellant vide office order No.18 dated 19.03.2020 (Annexure-X above) <u>Office Order No.15 dated</u> <u>19.03.2020 quoted by the appellant does not relate with the instant</u> <u>appeal.</u>

- 9. Against imposition of said penalty of Rs.5,44,584/- vide office order No.18 dated 19.03.2020, the appellant filed departmental appeal before the Chief Conservator of Forests, Northern Forest Region-II, Abbottabad vide his appeal dated 29.06.2020 (<u>Annexure-XIII</u>).He was given an opportunity of personal hearing but he failed to provide any cogent reason/proof, therefore, his appeal was rejected vide Chief Conservator of Forests, Northern Forest Region- II, Abbottabad vide his letter No.5599/GE dated 11.01.2021 (Annexure-XIV).
- 10. After rejection of appeal by the Appellate Authority, the appellant filed appeal before Khyber Pakhtunkhwa, Service Tribunal which is bared by law.

REPLY ON GROUNDS

a. In-correct. It is also to mention here that office order No.15 dated
 19.03.2020 quoted by the appellant relates to another case of Dost
 Muhammad, Forest Guard. The appellant is confusing the whole situation
 by mentioning irrelevant documents in the instant appeal for the reason



b.

best known to him. He has been proceeded against on account of shortfall in Talhar and Sando-gali afforestation area vide office order No.18 dated 19.03.2020 (Annexure-X above) as per provision of Efficiency and Discipline Rules, 2011. As per approved PC-I an independent Monitoring Team was constituted by the Administrative Department who visited the afforestation area of whole Division including the area under the charge/supervision of appellant and pointed out shortfall of 55 hectares as mentioned in Para-8 above.

Incorrect. Office Order No.18 dated 19.03.2020 has been issued by (Respondent No.3) being "Competent Authority" in the instant case, after going through all relevant record as well as affording reasonable opportunity of personal hearing as per provision of prevailing rules which is correct in the eyes of law.

- c. Incorrect. Proper enquiry has been conducted by constituting an Enquiry Committee who after going through all relevant record, conducted enquiry. He was provided opportunity of personal hearing during the course of enquiry as well as during the course of appeal before the Chief Conservator of Forests, Northern Forest Region-II, Abbottabad but he failed to provide any cogent reason/proof before the Enquiry Committee/ Appellate Authority in his defence. Therefore, Conservator of Forests, Watershed being "Authority" in the case issued office order No.18 dated 19.03.2020 and imposed penalty of Rs.5,44,584/- due to shortage of 55 hectares afforestation area.
- d. Incorrect. As mentioned in Para-© above, the appellant has been granted full opportunity of personal hearing/ crossed examination but he failed to provide any cogent reason/proof in his defence. Therefore, on the recommendation of Enquiry Committee, the (Respondent No.3) penalized the appellant which is correct in the eyes of law.
- e. Incorrect. The Enquiry Committee proved him guilty of the charge of Inefficiency, misconduct and corruption.
- f. In the instant Para, the appellant himself admits that the plantation under the project was carried out as per directions issued by the officers Incharge whereas in the appeal lodged before Chief Conservator of Forests, Northern Forest Region-II, Abbottabad (Annexure-XIII above)

۰.. ۰



dated 29.6.2020, the appellant is denying the facts of carrying out plantation in the said area and stated that the Talhar plantation area was planted by Mr. Waseem, Forest Guard whereas Sando-gali area was planted by Mr. Khan Afsar, Forest Guard which is totally in-correct and creates ambiguity, as he has himself signed the muster rolls of the said plantation area/watch and ward, therefore, the question of denying the facts does not arise. Muster rolls are annexed as **(Annexure-XV)**

He was required either to clear the shortfalls in the next season of plantation through concerned Chowkidar deployed in the said area or report to concerned Range Officer regarding situation of area but he failed to do so. The shortfalls of areas rest with full responsibilities on the shoulders of appellant.

So far as verification of success percentage and taking signature on muster roll by force is concerned, it is stated that:

The recovery imposed upon the appellant relates to 55 hectares shortfalls of Talhar and Sandogali afforestation area as pointed out by the Monitoring Team and not for un-success percentage of the area.

ii. Question of taking signature on the muster rolls forcibly does not arise as he has carried out the plantation in the said area which he is admitting in the said para. If he has any proof in this context, he should prove it before the Honorable Tribunal.

- g. Incorrect. Proper Chowkidars were deployed on both the areas i.e Talhar and Sando-gali. In this context, muster rolls of the said areas are annexed as (**Annexure-XV above**) which are duly signed, verified and certified by the appellant.
- h. Incorrect. As explained in Para © and (d) above, the action taken against the appellant is correct in the eyes of law.
- i. Incorrect. As explained above.

i.

- j. Appellant was heard in person. Detail reply already given in Para-5 of the reply on facts.
- k. That additional grounds shall be raised during arguments with permission of the Honorable Tribunal.

In view of the above facts on record and grounds, the appeal is against the facts. It is, therefore, humbly prayed that the petition may kindly be dismissed with cost in the best interest of justice and general public, please.

Respondents

Through .

Secretary Government of

Khyber Pakhtunkhwa Forestry, Briteria Marking and Wildlife Department Peshawar

Chief Central Southern

Forest Region-I Conservator of Forests Khyber Pakhtunkhwa, Peshawar

Conservator of Forests <u>Watershed Management</u> Circle Abbottabad

لمالده

Divisional Forest Officer Daur Watershed Division Abbottabad

Range Forest Officer Sherwan Watershed Range

Budget and Accounts Officer Forestry, Environment and Wildlife Govt. of Khyber Pakhtunkhwa Peshawar

- Chief duties of a Forest Guard incharge of a Duties of Forest Guard & beat are:--
 - (i) To be fully acquainted with his beat and to have knowledge of everything taking place (a) Beat Guardtherein.
 - (ii) To be fully acquainted with and to possess a list of the rights, privileges and concessions, that may be exercised by the people in the forests of his beat.
 - (iii) To observe the rules strictly for compounding forest
 - (iv) To carry out under orders of the Range Officer, repairs to the boundary pillars, roads and buildings in his
 - (v) To carry out, without orders-
 - (a) the maintenance of fences;
 - (b) tending operations in regeneration areas and plantings;
 - (c) weeding of young plants, but not to incur expenditure on these works without the Range Officer's. sanction.
 - (vi) to see that the shooting rules are observed and to put a stop to illegal shooting and trapping.
 - (vii) To regularly patrol all the forests in his beat and see that no illicit damage to the forest is caused and that no illicit encroachment on the forest land takes place. All breaches of forest rules should be reported immediately through the Guard Damage Report Book.
 - The duties of a Forest Guard incharge of a resin depot are:----
- (b) Resin Guard.
 - (i) To recruit sufficient labour for resin work, both during the tapping season and for preparatory work during the winter;
 - (ii) To maintain order and neatness in his depot, to see to the weighing, soldering, numbering and despatch of resin tins as laid down in orders;
 - (iii) To patrol his resin tapping areas and to see that the coolies are carrying out the tapping and collection to the best of their lability, and that the tapping rules are closely observed.

The duties of a Forest Guard employed on special works such as felling are :--(c) Guards on Special Works.

11

(i) To carry out such work to the best of his ability and to protect the interest of Government;

(ii) To be responsible for the protection of all forest produce and Government stores entrusted to his care.

The duties of a Forest Guard incharge of a river beat are:---

- (d) River Guards.
 - (i) To patrol the part of the river in his charge and to prevent the theft of timber in transit;
 - (ii) To be thoroughly conversant with the river rules and to detect and to report all breaches thereof immediately through the Guard Damage Report Book.
 - (iii) To keep the river chhandas clear of all stranded timber. For this purpose, he will remain in touch with the mates appointed by the drift contractors, and will see that every piece of timber collected is sent to the nearest catching depot.
 - (iv) To make every piece of timber received at the catching depot, according to the orders in force, and to enter it in the depot forms;
 - (v) If required by the Range Officer to do so, to check all Rafts passing through his beat and to prevent the raftsman collecting any stranded timber while in transit;
 - (vi) To report on the legal position of any timber lying within the three miles limit, for which a permit to saw has been applied.

The duties of a Forest Guard employed in a Sale Depot are-(c) Depot Guards,

- (i) To check the rafts on their arrival at the landing ghat and to report to the Depot Officer any discrepancies detected;
- (ii) To supervise the carriage of timber from the landing ghat to the Sale Depot and to see that no timber is lost in transit;
- (iii) To check and count the timber as it is received in

Divisienal Forest Officer Day r/M ater/shed Division Abbattabad

TTESTED

2.8.

Q.,

- (v) If required to do so, to take his turn at watching the depot by night;
- (vi) To supervise the removal of timber from the depot by purchasers and to see that none but timber marked with the sale hammer is removed.
- 2.9. (a) (1) The following posts in the West Pakistan Tochnical posts. Forest Department which at the time of appointment require technial knowledge of forest operations are classed as technical posts:--
 - (i) W. P. F. S., Class 1.
 - (*ii*) W. P. F. S., Class II.
 - (iii) Forest Rangers.
 - *(iv) Deputy Rangers.
 - *(v) Foresters.
 - (vi) Forest Guards who have passed the Forest School Course.

(2) Forest Guards posts require no technical qualifications at the time of appointment, but after 5 years or so Forests Guards in the majority of divisions acquire a knowledge of technical operations which entitles them to be classed as technical men.

A Forest Guard may be classed by his Conservator as a technical man when he possesses the following qualifications:----

(α) Minimum service 5 years.

- (b) A certificate that he is expert in at least three of the following operations:—
 - (i) Irrigation of plantations.
 - (ii) Nursery work and plantations.

(iii) Thinnings.

- (iv) Road and building construction.
- (v) Timber works in the Hills.
- (vi) Wattbandi and drainage.
- (vii) Demarcation and map reading.
- (viii) Floating and rafting.
- (*ix*) Timber Depot work.

*Note-If directly appointed then only when they have obtained the Forest School Certificate.

Note—A certificate will be given by a Divisional Forest Officer only after personal i spection of the Forest Guard's work,

ATTESTED

Divisional Forest Officer Daur Water shed Division Abbottabad

Rfld

Annezure_I(+)

DAUR WATERSHED DIVISION ABBOTTABAD Phone # 0992-9310305 Dated 26/4 12018

To,

No.

Mr. Khurshid Khan Deputy Ranger The then InchargeSherwan Watershed Range.

/DWS

Divisional Forest Officer

868


Subject: Inspection of Afforestation areas of BTAP in Sherwan Watershed Range Memo:

The undersigned on 25/04/2018 inspected the following plantation areas in Kuthiala and Sherwan Blocks of Sherwan Watershed Range carried out under the project Billion Trees Afforestation Project alongwith Mr. Shamraiz Range Officer Havelian Range who has been assigned additional responsibility as Incharge of Sherwan Watershed Range since 12/04/2018.

1. SANDHU GALI AFFORESTATION AREA

The plantation was carried out during monsoon 2016 over an area of 30 Ha under the project BTAP. The condition of the plantation area during the physical inspection was found miserable and pathetic. Following discrepancies were noticed during the course of inspection.

- About 5% survival was noticed during checking of the entire area.
- Area not properly demarcated and boundary pillars found missing.
- Fire damage was also observed and no fire report to this effect was produced.
- The quality and quantity of work was found substandard.
- No replacement works were carried out nor any effort observed to reclaim and rehabilitate failures.
- Chowkidar is being regularly charged but the condition of the plantation area does not support his presence.
- The area remained under the command and control of Mukhtiar Alam Forester who was retired from the service after attaining superannuation age. The area was transferred to Abdul Ghani Forest Guard upon verbal directives of the then RO Sherwan Mr. Khurshid without proper handing taking of the charge.
- No plantation Journal produced.



2. KUMHARAN

During monsoon 2017, plantation over an area of 40 ha was carried out under Billion Tree Afforestation Project. The following observations were noticed during physical inspection of the site

- Assessed upto 60% survival in the afforestation area. Chir and Euclyptus were the major species planted in the area.
- Failures not properly catered instead relied upon sowing of indigenous seeds.
- Porcupine damage to young seedlings of chir species was noticed.
- Irregular plant spacing.
- Boundary pillars were erected.
- Observed natural regeneration of chir pine.
- No plantation Journal produced.

3. KAEEN (Monsoon, 2017)

The area claimed to have been planted over an area of 50 Ha during monsoon 2017. During the course of inspection of this particular site noticed the following shortcomings.

- The area is contiguous to the other plantation areas but not properly demarcated with boundary pillars.
- The area already occupies established chir crop and the scope of plantation was seen limited. The site was not suitable for the plantation at all. The quality and quantity of work was found highly unsatisfactory.
- No Chowkidar was engaged in the area rather the adjacent chowkidars were given the responsibility to take care of so called plantation and ghost chowkidar is being regularly charged in the area.
- Heavy damage to the area caused by wild fire was prominent and no fire report to this
 effect communicated to Divisional Office. The plantation was mainly carried out under
 the tree cover which was found mostly dried.
- No plantation Journal produced.

ATTESTED Divisional Forest Officer Davy Water shed Division Abboxtabad

Forest CH er shed Division Days We Abbollabad

ATTESTED

4. KAEEN (Spring, 2017)

26 Ha plantation was carried out during spring, 2017. Noticed following observations during the course of inspection

- The area was properly demarcated and boundary pillars to this effect were found erected.
- Chowkidar engaged in the area. No planting stock to cater replacements were provided and instead sowing of indigenous species was relied upon. Fire damage also noticed but not properly documented and reported.
- Plantation journal also not produced.
- The quality and quantity of work in the area was found satisfactory.

Therefore, you are hereby directed to explain your conduct, as to why not initiate disciplinary action against you. Your reply must reach in this office within 7 days after issue of this memo. Otherwise it will be presumed that you have nothing to say in your defense and exparte action will be taken against you under E&D Rules, 2011.

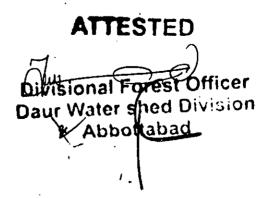
OPFICER DIVISIONAL FORES DAUR V VATERSHE /ISION ABBOT ABAC DWS

Copy forwarded to


- 1. The Conservator of Forests Watershed Management Circle, Abbottabad for information please.
- 2. Mr. Muhammad Shamraiz Incharge Range Officer Sherwan Watershed Range for information. He is directed to intimate the present status of remaining afforestation areas of Sherwan Watershed Range within a week's time most positively.

DIVISIONAL FOREST DEFICER DAUR WATERSHEP DIVISION ABBOUTABAB

ATTESTED Divisional Forest Officer Daur Water shed Division Abbottabad



NO 11/Ros dated 18/7/018. To The BPO Dawr W Shed Abbottaba). Jubjeit: Attitud & staff og Sheman ufstor Referre visit dated 17/7/018. range During the NUBit your good self has noticed Meno The Behaviour of Mr, Abdul Ghani & Jehtnig Almud Fs and present position & their detivities. The Such Like Condition Dam anable to maintain further activity of Sherwan upsur Vange with This attitud of Staf. It is there for requested to kindly Take action against The above Africials and approach to compitant authority for suitable Pensin for Showan wight range as I abread requested many times p Date 1944.74.7 18/ 7/018 Acettz. ATTESTED ATTESTED Pill Divisional Forest Officer Daur Water shed Division Dayr Water shed Division Abboltabad Abbortabad



CHARGE SHEET

I, Javed Arshad Conservator of Forests/PD Watershed Management Circle Abbottabad as competent authority, hereby charged you Mr.Abdul Ghani Forest Guard Incharge Tootni Afforestation areas.

That you, while posted as Incharge Forest Guard Afforestation area as noted above of Watershed Range Sherwan committed the following irregularities:

Being Incharge you have been planted Telhar Afforestation area 81 hectors which was planted under Billion Tree Afforestation Project . The Divisional Forest Officer Daur Watershed Division Abbottabad had inspected the afforestation site falling under your jurisdiction on 12.7.2018 and report submitted by Incharge Range Officer Sherwan Watershed Range vide No.14 dated 8.8.2018, the DFO Daur Watershed Division come up with the conclusion that this plantation has not been carried out in a professional manner. The planting and maintenance was showing a feeble condition besides, reflecting highly irresponsible attitude of you as being Incharge of said plantation area in planting as well maintenance activities.

Being Incharge of Kain area you have misappropriated the cost of 3.60 hac. The specia monitoring team measured the above area and found that the it has been charged as 24 hac instead of 20hac which has survival percentage of 32.67% and become in worst condition.

- 1. As per report of Special monitoring team shared with DFO Daur Watershec Division Abbottabad the difference between charged and actual area is 55 hac.out of 81hac. which seems that the amount of 55 hac. has been misappropriated by the Incharge Forest Guard.
- 2. No replacement works were carried out despite the instructions and directions c the DFO Daur Watershed Division, during visits, various meeting to this contes was held and clear cut instructions regarding safety and rehabilitation c plantation were issued by concerned but miseries are still intact and no improvement had been noticed.
- 3. The survival percentage of Talhar area is 25.27% same is badly below an unsatisfied and apparently seems that the amount charged against the abov area on account of plantation and watch and ward was misappropriated whic needs to be recovered and remitted in Govt. treasury.
- 4. No boundary pillars was erected on the site due to which the site identification not possible.
- 5. Pit to pit spacing found more then 10x10 which is not according to standard PC-I resultantly the charge amount against the plantation seem fake and bogus.

ATTESTED	ATTESTED
Divisional Forest Officer Daur Water shed Division Abbottabad	Divisional Forest Officer Daur Water shed Division Abbottabad

- 6. No sign board was installed on site which is necessary according to PC-I and directives regarding this issue has also been issued time to time.
- 7. Plantation journals was not updated and maintained according to the requirements.
- 8. Site selection was made on gossips and nothing has been done as per requirements.
- 9. No additional sowing was carried out and in this regards directions of higher ups was neglected badly.
- 10. No BTAP writing was seen on site which shows your utter negligence and disinterest in Govt. Works.
- 11. Watch Ward charged apparently bogus as non of progress has been traced out on site.
- 12. The survival percentage is seem so less and undesirable.

By reason of the above, you appear to be guilty of In-Efficiency, Mis-Conduct and Corruption under Rule-3 of the Khyber Pakhtunkhwa Government Servants (Efficiency & Disciplinary) Rules 2011 and have rendered yourself liable to all or any of the penalties specified in Rule-4 of the rules ibid.

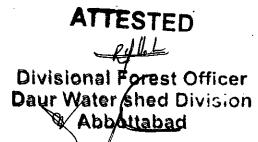
You are therefore required to submit written defense within seven days of the receipt of this Charge Sheet to the Inquiry Officer/Inquiry Committee as the case may be.

Your written defense, if any, should reach the Inquiry Officer/Inquiry Committee within specified period, failing which it shall be presumed that you have no defense to put in and in that case exparte action shall be taken against you.

Intimate whether you desire to be heard in person.

A statement of allegations is enclosed.

(JAVED ARSHAD) CONSERVIOR OF FORESTS/PD WATERSHED MANAGEMENT CIRCLE ABBOTTABAD



ATTESTED

FORES er shed Division Dau bboMabad

DISCIPLINARY ACTION

I, Javed Arshad Conservator of Forests/PD Watershed Management Circle as competent authority, am of the opinion that Mr. Abdul Ghani Forest Guard of Sherwan Watershed Range has rendered himself liable to be proceeded against, as he has committed the following acts/omissions, within the meaning of rule-3 of the Khyber Pakhtunkhwa Government servants (Efficiency & Discipline) Rules, 2011.

Statement of Allegations

ATTESTED

Divisional Forest Officer Daux Water, shed Division

Abbottabad

11

Being Incharge you have been planted Telhar Afforestation area 81 hectors which was planted under Billion Tree Afforestation Project. The Divisional Forest Officer Daur Watershed Division Abbottabad had inspected the afforestation site falling under your jurisdiction on 12.7.2018 and report submitted by Incharge Range Officer Sherwan Watershed Range vide No.14 dated 8.8.2018, the DFO Daur Watershed Division come up with the conclusion that this plantation has not been carried out in a professional manner. The planting and maintenance was showing a feeble condition besides, reflecting highly irresponsible attitude of you as being Incharge of said plantation area in planting as well maintenance activities.

Being Incharge of Kain area you have misappropriated the cost of 3.60 hac. The special monitoring team measured the above area and found that the it has been charged as 24 hac. instead of 20hac which has survival percentage of 32.67% and become in worst condition.

- 1. As per report of Special monitoring team shared with DFO Daur Watershed Division Abbottabad the difference between charged and actual area is 55 hac.out of 81hac. which seems that the amount of 55 hac. has been misappropriated by the Incharge Forest Guard.
- 2. No replacement works were carried out despite the instructions and directions of the DFO Daur Watershed Division, during visits, various meeting to this contest was held and clear cut instructions regarding safety and rehabilitation of plantation were issued by concerned but miseries are still intact and no improvement had been noticed.
- 3. The survival percentage of Talhar area is 25.27% same is badly below and unsatisfied and apparently seems that the amount charged against the above area on account of plantation and watch and ward was misappropriated which needs to be recovered and remitted in Govt. treasury.
- 4. No boundary pillars was erected on the site due to which the site identification is not possible.
- 5. Pit to pit spacing found more then 10x10 which is not according to standard of PC-I resultantly the charge amount against the plantation seem fake and bogus.

ATTESTED

shed Division

itabad

- 6. No sign board was installed on site which is necessary according to PC-I and directives regarding this issue has also been issued time to time.
- 7 Plantation journals was not updated and maintained according to the requirements.
- 8. Site selection was made on gossips and nothing has been done as per requirements.
- 9. No additional sowing was carried out and in this regards directions of higher ups was neglected badly.
- 10. No BTAP writing was seen on site which shows your utter negligence and disinterest in Govt. Works.
- 11. Watch Ward charged apparently bogus as non of progress has been traced out on site.

The survival percentage is seem so less and undesirable

For the purpose of inquiry against the said accused with reference to the above allegations, an inquiry officer/inquiry committee, consisting of the following is constituted under rule-10(1)(a) of the ibid rules:-

- Mr. Jawad Mumtaz Divisional Forest Officer
 (Chairman)

 Kunhar Watershed Division Mansehra
 (Chairman)
- 2. <u>Mr. Muhammad Nazir (Deputy Ranger) SDFO</u> (Member) Siran Watershed Sub-Division

The inquiry officer/inquiry committee shall, in accordance with the provisions of the ibid rules, provide reasonable opportunity of hearing to the accused, record its findings and make, within thirty days of the receipt of this order, recommendations as to punishment or other appropriate action against the accused.

The accused and a well conversant representative of the Department shall join the proceedings on the date, time and place fixed by the inquiry officer/inquiry committee.

(JAVED ARS CONSERVITOR OK FORESTS/PD WATERSHED MANAGEMENT CIRCLE ABBOTTABAD

Divisional Forest Officer Dawr Water shed Division Abb<u>attabad</u> Divisional Forest Officer Daur Water shed Division No. 2376-79 /E..

Abbottabad

the $9^{-11}/2018$

Copy alongwith copy of charge sheet forwarded to:-

dated

Z.

1.

3.

4.

Mr. Jawad Mumtaz Divisional Forest Officer Kunhar Watershed Division Mansehra

Muhammad Nazir (Deputy Ranger) SDFO Siran Watershed Sub-Division

For information and necessary action. Enquiry file from page 01 to____ is enclosed herewith. They are directed to immediately finalize the proceeding within stipulated period of (30) days against Mr. Abdul Ghani Forest Guard.

Divisional Forest Officer Daur Watershed Division Abbottabad for information and necessary action with reference to his letter No.716/DWS dated 02/11/2018. He is directed to depute well conversant representative/persecutor as and when called by the enquiry committee and also provide the relevant record as and when demanded by the enquiry committee under intimation to this office.

Mr.Abdul Ghani Forest Guard for information. He is directed to expedite his reply (written defense statement) to the Inquiry Officer/Inquiry Committee within 15 (fifteen) days and also appear before the Inquiry Officer/Inquiry Committee as and when called for the purpose of inquiry proceedings.

(JAVED ARSHAD) CONSERVIOR OF FORESTS/PD NAGEMENT CIRCLE WATERSHED M ABBOTTABAD/

ATTESTED Divisional Forest Officer

Dawr Water shed Division Abbottabad

ATTESTED

Daur Water shed Division

Abbattabad

onal Forest Officer

gnneselve - II بخدمت جناب چيئر مين صاحب انكوائر يكميثي/ ڈويژنل فارسٹ آفيسر صاحب کنہار واٹرشيڈ ڈويژن مانسہرہ ن: دفاعى جوابDefense Reply يشمن جارج شير 19/2-376 بجريد 9/11/2018 سالى گزارش ہے کہ تھائق کے برعکس اورزینی سیائی سے روگردانی کرتے ہوئے سائل کو درج بالا چارج شیٹ دی گئی ہے۔ جبکہ تھائق درج ذیل ہیں۔ ید که الزامات فرضی بیں جن کی سائل بھریور تر دید کرتا ہے۔ بركر رقبة تلهار مين ندتومي في بانكيش كروائي باورنداى اس رقب كاكونى علم ب حقيقت مي مدرقبه وسيم فارست كار دف لكايا تعار أس وقت کے جنابR.O ساحب اور فارسٹر صاحب نے مجھ سے زبر دی M.Roll بنوائی تھی کہ بیفارسٹ گارڈیا ہے اسے کچھ پتانہیں ۔ لہٰذا انھوں نے جبرا بجص مشرول جاري کی اور بنوائی۔ اس سے قبل بھی مجھےا یک جواب طبی نمبر 1483 مورخہ 28/02/2018 دی گئی۔ جس کامیں تفصیلا جواب دے چکا ہوں۔ کابی برائے ملاحظہ لف هذا ہے۔ اس ^ی بسی رقبہ تلہارکوا کتوبر 2017 میں جناب کنز رویٹرصا حب نے چیک کیااورانیجارج فارسٹ گارڈ گلزاراحمد شاہ کوچارج شیٹ دی اور تفصیلا انکوائری کر کے نقصان کی ریکوری کی گئی۔جس کاریکارڈ ڈویژنل آفس میں موجود ہے۔ملاحظہ کے لیے طلب کیا جاسکتا ہے۔ جہاں تک رقبہ کا نمیں کاتعلق ہےتو جناب عالی بید قبہ میں نے سپرنگ 2017 میں لگایا ہے جو کہ مسٹرول نمبر 431 برائے ماہ فروری 2017 میں 21 میکٹر چارج ہے۔اور مانیٹرنگ رپورٹ میں بیر قبہ 20.40 میکٹر آیا ہے۔24 میکٹر مجھے علم نہیں ہے۔الہٰ داس رقبہ کو 20.40 میکٹر نصور کیا جائ - جہاں تک اس رقبہ کی age% کانعلق ہے تو مانیٹرنگ ٹیم نے صرف ایک جگہ سے پلاٹ لیا ہے ۔ باتی رقبہ شکل ہونے کی دجہ سے چھوڑ دیا تھا۔ مانیٹرنگ ریورٹ میں دی گئage فرض ہے جبکہ حقیقت کا تناسب %60 ہے۔ جناب عالى خود بھى موقع ملاحظہ كريكتے ہی۔ چارج شیٹ میں عائد کردہ الزمات کی وضاحت درج ذیل ہے۔ پر اگراف نمبر 1 میں جواب واضح کردیا ہے۔ جن رقبہ جات کا چارج میرے پاس تھا میں نے ہدایت کے مطابق ان رقبہ جات میں مون سون 2018 میں کا م کردائیں ہیں جو کہ رقبہ صوبن گلی، تھند کلال ، توتی اور منگلد رہ ہیں۔لگائے گئے یودہ جات کا اندراج مانیٹرنگ رپورٹ میں موجود ہے۔ملاحظہ کیا جاسکتا ہے۔اسی خمن میں جناب ڈی۔ایف۔اوصاحب تیمورالیاس صاحب کی خط و کتابت بھی ریکارڈ پرموجود ہے۔age% کاتعین کیا جاسکتا ہے۔ غیر متعلقہ ہے دضاحت جواب کے پیرا گراف نمبر 1 میں کردی گئی ہے۔ میری زیرنگرانی تمام رقبہ جات کے باؤنڈ ری پلر زاب بھی موجود ہیں۔ ملاحظہ کئے جاسکتے ہیں۔ اس شمن میں میرے جواب کا پیرانمبر 2 ملاحظہ فرمائیں۔ ATTESTED Pullt سائن بور ڈموقع برموجو دہے۔ Divisional Forest Officer مير _ ساتھ موقع پر موجود ہے۔ **ATTESTED** Daux Water shed Division XAbbo tabad visional Forest Officer Daur Water shed Division Abbolabad

(25) (2) (25) مير ي ما تعلق ہيں ہے۔ مير ب ساتھ تعلق نہيں ہے۔ Additional Sowing كى تى بى كەلدە جات موجود بى _ ملاحظہ کئے جاسکتے ہیں۔ BTAPرائيلىكى PC-1 مى كونى Provision بى تبيس ب-کوئی واچ اینڈ دار ڈنہیں کی گئی ماسوائے مون سون کے بھی پودہ جات مہیانہیں کیے گئے ۔لہٰذاالزام بے بنیاد ہے۔ درج ذیل حقائق کی روشن میں مجھ پر عائد کردہ الزامات فرضی ، موقع کے برعکس اور بے بنیاد ہیں۔ لہٰذا استدعا ہے کہ سائل کوتمام الزامات نے عزت ہری فرمایا جاد ہے۔ بندہ انصاف بسندی اور غریب بروری پر تمام عمر جناب کی صحت اور خوشحالی کے لیے دعا گور ہے گا۔ العارض بجنسم المعارف سائل عبدالغني فارست گارژ دوژ واژشیژ دو رژن شيروان والرشيذرينج ايبث آباد قوم: 17/12/2018 ATTESTED Pellat Divisional Forest Officer TESTED Daur Water shed Division Abbattabad Officer Daur Water shed Division Abbottabad 53 10 54

		An	nenure-E
	OFFICE OF THE DIVISIONAL FOREST OFFICER KUNHAR WATERSHED DIVISION MANSEHRA	Phone No. 0997 381001	No. <u>1147-52</u> /KWI Dated <u>25/01</u> /2019
1.	Mr. Shabir Ahmad Deputy Ranger the then I/C Sherwan Watershed Range	(C/O DFO U Division Man	nhar Watershed sehra)
· 2 .	Mr. Khurshid Khan Deputy Ranger the then Incharge Sherwan Watershed Range.	(C/O DFO Dat Division Abbo	ur Watershed ottabad)
3.	Mr. Sajid Khan Forester The then Incharge Watershed Range	do	
4.	Mr. Gulzar Ahmad Shah Block Officer Kuthiala Block	do	
5.	Mr. Ishtiaq Ahmad ForestGuard	do	
6.	Mr. Abdul-Ghani Forest Guard	do	

Subject:

DISCIPLINARY PROCEEDINGS AGAINST THE OFFICERS/OFFICIALS OF DAUR WATERSHED DIVISION ABBOTTABAD.

Memo.

Ref. this office letter No. 534-39/KWM dated 20/11/2018; No.625-30/KWM dated 12.12.2018 and No.1135-38/KWM dated 22.2.2019.

In this connection you are directed to attend the office of the undersigned on 28/02/2019 at 10.00 hours for personal hearing so that the inquiry proceedings could be completed accordingly.

Divisiona Forest Officer Kunhar Watershed Division Mansehra

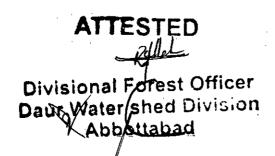
No. 1153 - STKWM


Copy forwarded to the:-

- 1. Conservator of Forests/PD Watershed Management Circle Abbottabad for favour of information with reference to this office endorsement letter No. 540-42 dated 20/11/2018 please.
- 2. Divisional Forest Officer Daur Watershed Division Abbottabad for information with reference to this office endorsement letter No. 540-42 dated 20/11/2018. He is requested to deliver the letter to the accused officials under proper receipt which should be sent to this office for record. He is also requested to direct Prosecutor to join the disciplinary proceeding on the date, time and venue fixed above.
- 3. Divisional Forest Officer Unhar Watershed Division Mansehra for information. He is requested to deliver the letter on the subject to Mr. Shabir Ahmad Deputy Ranger Incharge Battagram Watershed Range under proper receipt which should be sent to this office for record.

Divisional Forest Officer Kunha Watershed Division Mansehra

F:\Inquiry.doc



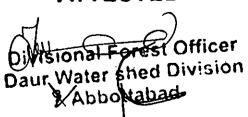


G, 22 11/1 nla 1 . . 1 8 کعی ۶ انہ 0 -6 2 ريمي الم کرری ا رین قلی، کغذ 0 $\overline{\mathcal{N}}$ とう حع) کہ M2 كرا كرواما اكترج محجو ىر ج تع حطالي 2 40 1) we al 015 ./. 91 F:\Inquiry.doc 0 ATTESTED ATTESTED Pull Divisional Forest Officer Divisional Førest Officer Daux Water shed Division Dater Water shed Division Abbottabad Abb

Cur in Do Aler P. 1. Elion'Se آ کا b Here Ð F:\Inquiry.doc ATTESTED ATTESTED

Divisional Forest Officer Daux Water shed Division Abbottabad

I









 Phone No.
 No.
 ##3
 /KWM

 0997 381001
 Dated
 18
 7
 /2019

То

The Conservator of Forests/PD Watershed Management Circle Abbottabad.

OFFICE OF THE


DIVISIONAL FOREST OFFICER

KUNHAR WATERSHED DIVISION MANSEHRA

Subject: CHARGE SHEETS/DISCIPLINARY CASES

Memo: Ref. your office letter No. 7807/E-f, dated 28/06/2019.

The inquiry reports alongwith inquiry files of the following officials of Daur Watershed Division Abbottabad duly investigated/completed by the committee for favour o information and further necessary action.



- 1. Mr. Khurshjd Khan Deputy Ranger
- 2. Mr. Mr. Sajid Khan Forester.
- 3. Gulzar Ahmad Shah FIG. 4. Aboul GhamiFIG.

(Inquiry file from page No. 1 to 9)

(Inquiry file from page No. 1 to 59)

(Inquiry file from page No. 1 to $\underline{b3}$) (mginy file 760m Page NO: 1 to 59)


(E.A.A)

Divisional Forest Officer Kunhar Watershed Division Mansehra (Chairman)

No. 114 /KWM

Copy forwarded to the Divisional Forest Officer Daur Watershed Division Abbottabac for of information please.

Divisional Forest Officer Kunhar Watershed Division Mansehra



? DFO F:\Inquiry.doc حابی معرب الم تین والی معلم ATTESTED prest Officer sted Division Daur Wa aad Divisional For est Officer ned Division

AQUIRY REPORT / DISCIPLINARY PROCEEDINGS AGAINST ABDUL-GHANI OREST GUARD OF DAUR WATERSHED DIVISION ABBOTTABAD INITIATED VIDE CF/PD WATERSHED CIRCLE ABBOTTABAD LETTER NO. 2376-79/E, DATE 9/11/2018,

Read-with.

- Conservator of Forests/PD, Watershed Management Circle Abbottabad office endorsement No.2381-82/E-F dated 09.11.2018.
- 2. Charge Sheet/Memo of allegations bearing No.2376-79/E dated 09.11.2018
- 3. Divisional Forest Officer, Kunhar Watershed Division Mansehra office letter No.534-39/KWM dated 20.11.2018.
- 4. Divisional Forest Officer, Kunhar Watershed Division Mansehra office letter No.625-30KWM dated 12.12.2018.
- 5. The Conservator of Forests/PD, Watershed Management Circle Abbottabad office)endorsement No.3180-81/E-F dated 12.12.2018
- 6. Application preferred by accused official dated 26.11.2018
- 7. Reply furnished by accused official dated 17/12/2018
- 8. Divisional Forest Officer, Kunhar Watershed Division Mansehra office letter No.1135/KWM dated 22.02.2019.
- 9. Divisional Forest Officer, Kunhar Watershed Division Mansehra (office) letter No.1216/KWM dated 01/03/2019.
- 10. Personal hearing conducted on 06.03.2019
- 11. Divisional Forest Officer, Kunhar Watershed Division Mansehra office letter No.1650/KWM dated 23/05/2019.
- 12. Divisional Forest Officer, Daur Watershed Division Abbottabad office letter No.2165 dated 30/05/2019 (enclosed monitoring report). 13. DFO, Yumburt which is miner Munches Latter No.

1. Brief History of the case:

Mr. Abdul-Ghani Forest Guard (hereinafter referred as an accused) was charge sheeted directly by the Worthy Conservator of Forests/PD Watershed Management Circle Abbottabad with the charges of Inefficiency, Mis-conduct & Corruption while he posted as Incharge Forest Guard Tootny Afforestation area of Sherwan

ATTESTED ATTESTED Rellat ørest Officer Divisional Forest Officer Daur Water shed Division Daul Water shed Division Abbottabad Abbattabas

Watershed Range due to irregularities pointed out in planting, sowing and maintenance of the plantation areas detail depicted vide charge cited above.

2. <u>Proceedings/Discussions</u>

On the issuance of charge sheet/Memo of allegation, a departmental Inquiry committee was constituted consisting of the undersigned alongwith Mr. Muhammad Nazir Deputy Ranger to probe into the matter and thoroughly investigate the conduct of the accused under the provision of Khyber Pakhtunkhwa Government Servant (Efficiency & Discipline) Rules 2011. The accused official was called on to appear before the Inquiry Committee alongwith defenses reply/written statement and to explain his position about the charges leveled against him. The accused strongly rebutted the charges with detail justification in argumentative and rational manner detail contained as per his defense reply/statement annexed as (Annex-A). During the course of personal hearing the accused official has stated that:

- > He is still in-charge of Kian, Kamrian, Pind and Habibabad.
- > He was posted on Tootni, Soban Gali and Thana Kalan.
- He has prepared Boundary Pillars.
- The area was measured from top to bottom on the directives of Forester.
- The said plantation was not carried out by him nor did he rehabilitate the area.
- He has not carried out the said plantation, however some boundary pillar existed on spot.
- He has carried out plantation work over an area of 21 Hectare and the same was charged.
- The survival %age of the said area is up-to the mark now after taking pain-full efforts which can be inspected at any time.

ATTESTED Pelle **Divisional Forest Officer** Daux Water shed Division Abbo Mabad

ATTESTED Officer onal Daur Water shed Division Abbottabad

Some of the lapses and excesses regarding sowing, restocking and maintenance are covered by the restocking and giving proper re-course with scientific approach to the plantation areas which afterwards are reported.

FINDINGS

After detailed discussion, cross examination during personal hearing, written reply submitted by the accused and from record of latest monitoring report, the difference/shortfall in Telhar Afforestation area, activity carried out during Monsoon 2017, area of plantation reported by Monitoring Team as 25.98 hectare with a total shortfall of 55 hectare and clearly shows In-efficiency and a huge loss to Government exchequer and mis reporting.

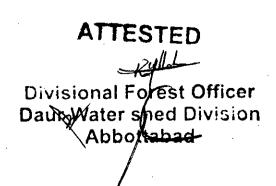
Furthermore, regarding the shortfall in Kain area reported by monitoring team is not on part of accused forest guard as the concerned Forest Guard has charged area up-to 21 hectare and the area reported by Monitoring Team dated 26/04/2019 as 20.40 hectare. The survival %age of the plantation is 63.68%, which is improved by beating-up the area.

RECOMMENDATION

In the light of foregoing facts/disciplinary proceedings/relevant record/inquiry files and statements of all concerned as mentioned above I, Jawad Mumtaz, DFO Kunhar Watershed Division Mansehra in the capacity of Inquiry Officer conferred upon me under the provision of Government Servants (Efficiency & Discipline) Rules 2011 duly amended, hereby concluded that the charges of Inefficiency, Misconduct & Corruption are established against the accused official. The amount charged on 55 hectare of Telhar plantation area may be recovered from accused

Forest Guard.

(JAWAD MUMTAZ) INQVIRY OFFICER/ DIVISIONAL FOREST OFFICER KUNHAR WATERSHED DIVISION MANSEHRA



ATTESTED - Officer ater shed Division Abbettabad





Fax: 0992-9310303

OFFICE OF THE CONSERVATOR OF FORESTS WATERSHED MANAGEMENT CIRCLE ABBOTTABAD No. <u>15 80</u>/E-F, dated 04/09/2019

Mr. Abdul Ghani, Forest Guard of of Sherwan Watershed Range C/O Divisional Forest Officer Daur Watershed Division Abbottabad

Subject:-

ENQUIRY AGAINST MR. ABDUL GHANI, FOREST GUARD OF DA WATERSHED DIVISION --SHOW CAUSE NOTICE THEREOF

P-19

Reference this office letter No.2376-79/E dated 09/11/2018.

I, Sagheer Ahmad Malik, Conservator of Forests Watershed Management Circle Abbottabac competent authority, under the Khyber Pakhtunkhwa Government Servant (Efficiency : Disciplinary) Rules, 2011, do hereby serve you Mr. Abdul Ghani, Forest Guard as follows.

The enquiry committee was constituted vide this office No.2376-79/E dated 09/11/2018, conducting the enquiry against you and submit the finding within 30 days. The enquiry office onducted the enquiry and submitted findings vide his letter No.113/KWM dated 18/07/20:

As per recommendation of enquiry committee, the charges of in-efficiency mis-conduct a corruption have been proved, against you during the enquiry proceeding.

As a result thereof, undersigned being a competent authority, have decided to impose recovery of shortfalls upon you.

You are therefore required to show cause as to why the aforesaid penalty should not imposed upon you and also intimate whether you desire to be heard in person.

Therefore, you are hereby directed to furnish your reply to the Show Cause Notice with week time of the receipt of this Show Cause Notice otherwise it shall be presumed that have nothing to say in your defence and ex-parte decision will be made against you.

A copy of the findings of the enquiry officer/enquiry committee is enclosed for your person record.

(Please acknowledge receipt)

ATTESTED

Encl: As above.

(Sagheer Ahmed Malik) Conservator of Forests Watershed Management Circle Abbottaged

t Officer ater shed Division abaer

Copy forwarded to Divisional Forest Officer Daur Watershed Division Abbottabad information. He is directed to deliver the above letter to addressee under proper receipt __submit the same to the under signed for record further necessary action.

Divisional Forest, Officer Daur Water shed Division Abbo

ATTESTED

Conservator of Forests € Watershed Management Circle / Abbottabad /

برمت حباب تسرروبير ما · · وارز منبد مسرك العبية باد Y. بوساطت رینج اسر سنبروان وار شید دور وار شید دوران ایت ازار عموان - مشوكا ز موت ATTESTED Divisional Forest Officer 4/9/2019 1580/E-F دبا بیلی می محوله بالا من مدوی کو نادیلی بدانتظامی اور کر کا مرا مرا Daur Water shed Division بسراس مابت مير الجهار وحود کے ليے کہا گيا و کم ملکار روقيہ بيلاش ميں حکام ک می 2- موں نہ اس برج رقم مدن سے ریکور کا با عالموه في معروفات بيش أنكى رحابزت على بها ع . به کم رقبه تلهار استرن ما لا نے تحویز کر سے سنج کاری کا کام سنوع کما تو وسیم فارم یک کارڈ نے سنجر کاری کا کا ستروع کیا - ازاں لعبر عدوی کو وقال لعتات مردما كما . ۲- به كم رقبه كارسار مع اور اس كاروته ربع ا مزادر خار ك دمه حدر ع م اسک حدور لعبن ار ج دین ادر بوفت تیار، مسترول سر دارمان ای کم کند ر متب ع . ما رست مارد كورس مايت كا علم مهنى هوما تم رقيد تشاب -··· بیمته فارست گارد محد و سرف مود ا جات لاکر د بی میں اور سنج کار کا کا مداست د ی من مح توزی آمام مودی کمیان کمان الما ی من . وه سنبر کارم کرا در ما ه ٥ - بيركم الرميانش من رقيم كما تومير رميج السر ادر ٢٦ وك ك دمه دارى مى م ده ورزی کویر وقت بتیاتے ادر مرابت دینے ادر کودا قاب وزام کرے د بع مدر بن الله مراجع ما ب مود و التعنيم كار كالع العبر و ماس ادر مودون کے در معانی فاصلہ میں سوب کو نظرار زردیا کیا ادر ٥١٥ من سے وزیر این ٢٠ ٥١ من میں سوب کو نظرار زردیا کیا ادر ٥١٠ من سی سے وزیر این بر مانی از ۲۰ من میں معادی معادی معادی میں معادی معادی میں معادی معادی میں معادی م 212 - aren ie cartin d' in a no an in his star i g I m

المكن مدى توالي تولى مرابي لمن دى في . - يمكم رقبتم من اب على مودا مات الرساري ما من توده الا بدا كرابر میس رسم میں سی میں یہ بی ور سے ور مسی ور میں میں مواق جبکہ موردا مات یور س ٨٠ متر مركم يعاش كرت دمت ميم ت يهرون حدود تر تر بجات ابني رها است ارت کا اتخارائ سات کا حب کا مت کرده او سنجر کارم) پیمانش سے ماہر کر دیا . حربے تمی دانغ حولا کے استی پیارش دور روک دار کی . یا بودا دابت سفار است حساب کایا فالمت ع مدر في في در الم الم مدن نے رہ بیکڑ کے بے جو بودا طرت اکو دیتے کے اس کا سنت کر دہے ا کی می کا د مرداری مدون ماند مین حوال بعلم ا کی دم داری ر بنجانم می مرتبع کم الموں نے مردی کو جوراتیم تبایل اور جو بود و ال مىن مرزى نے توں كو تا تو يہ ي المذار ترماع، وزن كوي اس مى كادم دار تعبر المالعات م سابى ے : استاع مردی کو درج بالا مقانی ک بنیاد بر مرد و الا کا دے مزیر اندسام مردی کو ذرقی طور بیش مور مزیر و ما م آ مدونه عدرالعنى فارس مرارد مرولان ب A.-ahan Fg ATTESTED Deted 23-9-2019 ATTESTED onal Forest r Water (shed Divisio Abb Divisional Førest Officer Daux Water shed Division Abbattabad

sherni



OFFICE ORDER NO. 18 DATED ABBOTTABAD THE 19 103/2020, ISSUED E SAGHEER AHMED MALIK CONSERVATOR OF FORESTS, WATERSHED MANAGEMENT CIRCL ABBOTTABAD.

READ WITH

Whereas:-

- Conservator of Forests/PD, Watershed Management Circle Abbottabad office endorsement No. 2301-82/E dated 9.11.2018.
- 2. Charge sheet issued to accused vide Conservator of Forests Watershed Management Circle Abbollab letter No. 2376-79/E, dated 9.11.2018
- 3. Divisional Forest Officer, Kunhar Watershed Division Mansehra office letter No. 534-39/KWM dat 20.11.2018.
- Divisional Forest Officer, Kunhar Watershed Division Mansehra office letter No. 625-30/KWM dat 12.12.2018
- 5. Conservator of Forests/PD, Watershed Management Circle Abbottabad office endorsement No. 3180-81/E dated 12.12.2018.
- 6. Divisional Forest Officer, Kunhar Watershed Division Mansehra office letter No. 1216/KWM dated 01.03.201
- 7. Reply furnished by the accused official dated 17.12.2018.
- 8. Personal hearing conducted on 6:03,2019.
- 9. Enquiry report submitted by the enquiry officer vide DFO Kunhar Watershed Division Mansehra letter N 263/KWM dated 21.08.2019.
- 10. Show cause notice bearing No. 1580/E-F dated 4.09.2019 served upon to the accused official 1 Conservator of Forests Watershed Management Circle Abbottabad
- 11. Reply furnished by the accused in response to the show cause notice dated 23.09.2019.

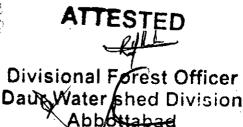
12. Personal hearing dated 18/03/2020.

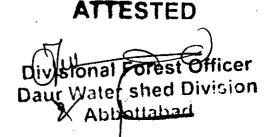
BRIEF HISTORY OF THE CASE.

Whereas:- Mr. Taimur Ilyas Divisional Forest Officer took over the charge of Daur Watershed Division c 08:06:2018 and reported that he has conducted tour of Sherwan Watershed Range on 13:06:2018, 6:07:2018 07:07:2018, 12:7:2018, 17:07:2018 and 22:07:2018, checked the field activities carried out under BTAP an observed some serious nature irregularities. The task assigned to the field staff i.e. alforestation work but the failed to complete the assignment.

PROCEEDING.

Whereas: On receipt of the report from the Divisional Forest Officer Daur Watershed Division Abbottabad t scrutinizing the conduct of the incharge Range Forest Officers, Foresters and Forest Guards a committe comprising upon M/s Jawad Mumtaz Divisional Forest Officer Kunhar Watershed Division Mansehra an Muhammad Nazir SDFO Siran Watershed Sub Division Mansehra was constituted vide lette No. 2360-63/E dated 9.11.2018. Charge sheet and memo of allegation was served upon to the accused officia The accused official submitted his report to the enquiry committee vide his letter dated 1.3.2019. On receipt c reply to the charge sheet the enquiry committee called the accused official for personal hearing vide letter No. 534-39/KWS, dated 20.11.2018, No. 625-30/KWM dated 12.12.2018 and No. 1147-52/KWM dated 25.2.2019 and heard in person on 28.02.2019 and also give the opportunity for cross examination. After detailed enquiry the enquiry committee submitted his finding to the Conservator of Forests Watershed Management Circle Abbottabad vide letter No. 263/KWM dated 21.08.2019. On receipt of enquiry report a show cause notice bearing No. 1612/E-F dated 04.9.2019 served upon to the accused official. In response to the said show cause noticed hit submitted his reply dated 5.12.2019. The accused official also heard in person on 18/03/2020.





DISCUSSION.

Whereas: Divisional Forest Officer Daur Watershed Division Abbottabad personally inspected the plantation si which were carried under Billion Tree Afforestation Project (BATP) by the staff under the supervision of Rang Forest Officer Sherwan but the areas were less than the charged in the Muster roll. The detail of the areas whe plantations were carried out and not according to the payment paid to the laborers and Chowkidar and mentione in the charge sheet are as under;-

Status as per charge sheet

Name of area	Area charged (Ha)	Area measured (Ha)	Difference
Talhar	81.00	26.00	55.00
Mangaldara	62.00	39.14	22.86
SherbaiGramery	90.00	83.00	07.00
ThannaKalan	61.00	35.00	26.02
Kasaki	56.00	20.61	35.39
Sandogali	30.00	24.35	05.65

On the above short coming the enquiry committee conducted detailed elaborations about the shortage i plantation area, free grazing, engagement of bogus Chowkidars hired for the areas. After perusal of the reply t the charge sheet, personal hearing, cross examined and kept in view the latest monitoring report of the are prepared by the monitoring team wherein irregularity mentioned is tabulated as under:

Status as per latest monitoring report;

Name of area	Area charged (Ha)	Area measured (Ha)	Diff: (Ha)	5% concession (+)	Net diff:	Amount	Survival %age
Talhar	81.00	25.98	55.02	4.05	50.97	1007167	54-59
Mangaldara	62.00	39.14	22.86	3.10	19.76	390458	0
Gramery 1 &II	90.00	81.00	09.00	4.00	05.00	98800	70-75
ThannaKalan	61.00	35.00	26.00	3.05	22.95	453492	58-63
Kasaki	56.00	20.61	35.39	2.80	32.59	643978	0
Sandogali	30.00	24.35	05.65	1.50	04.15	82000	80-83

On the above facts the enquiry committee submitted his finding that:-

It has been concluded that the survival % age is improved in the plantations, whereas the shortage in the area/plantation as per charge sheet served upon the accused dated 9.11.2018 and as per latest monitoring report dated 12.5.2019 the short fall still stands neither improvement found and nor proper evidence/defense/cogent reasons in this regard has been provided by the accused official.

The shortfall may either be recovered or the shortfall may be rectified/ maintained by the accused official.

Whereas beside above all the areas have been checked with the paid vouchers it has been observed that the same activities of the case have been done by Mr. Shabir Ahmed I/C Range Forest Officer and Mr. Abdul Ghani Forest Guard as I/C of work. Therefore original position according to Muster Rolls and Amount charged are as under;-

ATTESTED **Divisional Forest Officer** Dater Water shed Division Abbottabac

TTESTED ivision Dau

y Status as per vouchers

#	Name of area	Area charged	Area measured by the monitoring team	Diff:	5% concession according to the provision of PC-I	Net diff:	Amount recover- able	Remarks
1.	• Talhar	81	25.98	55.02	4.05	50.97	1007167	Relates to Shabir RFO &Abdul Ghani FG
2	Sandogali	30	24.35	5.65	1.50	4.15	82000	Relates to Shabir RFO & Abdul Ghani FG
	G. Total	<u></u>	J	I		L	1089167	

In the light of above exposition 1, Sagheer Ahmed Malik in the capacity of authority under section 2 (c) of Efficiency and Discipline rules 2011 fully agree with the recommendation of enquiry committee and do hereby imposed upon recovery of one half of the total recoverable amount worth Rs. 5,44,584/- (Rupees Five lacs forty four thousand five hundred and eighty four) only on Mr. Abdul Ghanni Forest Guard in the best interest of state.

(Sagheer Afimed Malik) Conservator of Forests Watershed Management Circle Abbottabad

Memorandum;-

Copy for information and necessary action forwarded to the:-

- 1- Chief Conservator of Forests Northern Forest Region-II Abbottabad for favour of information.
- 2- Divisional Forest Officer Daur Watershed Division Abbottabad for information. He is directed to recover the above amount from the above named official at an early date and intimate the outcome of recovery to the undersigned for record and further necessary action
- 3- Divisional Forest Officer Kunhar Watershed Division Mansehra for information.
- 4- Mr. Abdul Ghanni Forest Guard C/O Divisional Forest Officer Daur, Watershed Division Abbottabad for information. He is directed to deposit the above amount into Government treasury at an early date.

Daur

5- Office order life.

Conservator of Forests Watershed Itlanagement Circle Abbottabadh

Received A-enamit

ATTESTED

cer

shed Division

ottabad

ATTESTED Reflate Divisional Forest Officer Dabs Water shed Division Abbottabad

XI (47 . Date of visit:

~ 5 () 1 Ċ 8 28

J		-			•	1		í f	らわて	
1	A		· •				7 J	28.5	Sep-2018	
	1.10	-billion tree	Block Plantation				Date of visit:		erwan	
9		∕*fype:	Block Planation Daur Watershed Division				Range:		nsoon, 20°	
	orest	Division:	Gulzar Ahmad Shah FG.				Date of Plantation	. ,	100011, =-	
		tion Incharge:	Talhar.				Monitored	a da ante a secto	Rem:	
	.ocati	on:	mentation Record	Reported	•••		Y-3422193			
	<u>Z.</u>	GPS reference & Docu	ordinates	X-7314416		<u> </u>	(55.02 ha shortfall)		<u> </u>	
	- <u>i</u>	Area of Plantation	(Ha)	81 Ha	25.9	nunal land				
		Ownership status	·	Private land	No		······································		Ţ	
		Agreement with C	wner(s) of Land	Yes Yes	No	Updated	Requires updation			
	v	Map of Plantation	area	Yes	No	Updated	Requires updation	<u>n</u>		
	vi	Plantation journal	maintenance	Yes	No	Updated	Requires updation			
	vii	Pre – activities pr	hotographs with frequency	Yes	No	Updated	Requires updation		· 	
	viii	Post – activities p	hotographs with frequency loose stone boundary pillars	Yes	No	· .	······			
	<u>ix</u>	Sign board affixed	d		No					
	<u>×</u>	Existing natural v	egetation	Chir, Altanthu	s, Fig,	Olive, Bata	ngi.			
	xi xii	Relief of the area	(%age)	Hilly terrain h	aving r					
				Yes	NO	L		· · · · · · · · · · · · · · · · · · ·	84 - 1 - 1 - 1 - 1 - 1	
	AA.	Technical Param	eters and Cultural Practices	kregular space	ing di					
	i	L - way t of the ela	ntation	Fielda spar						
	li	Sample plot 50	feet (circular plot) = 0.07 ha	Sited up due	to hill	y terrain.		·	_ <u>_</u>	
	 	a Pits dimensi	on	64.67						
	 	b Pits density		megular.						
	 	c Spacing d Species plar	nted	Eucatypus, (<u></u>	·	· · · · · · · · · · · · · · · · · · ·			
	 -	Source & mecha	nism of watering/irrigated	Rainwater					_	
•	l iv	Overall specie C	omposition by ratio (in plots)	Eucalypus 1	<u>576, C</u>					
	li v	Overall Survival	Percentage (%)	20.10% Docones						
	vi	Vegetation throu	igh sowing/dibbling.	1 RF0, DF0.					and the second	
	vii	Departmental M	onitoring.		· ·	5		<u> ////////////////////////////////////</u>	臺西北部的於	
		. General Observa	ations ite totally failed which had bee	en beaten up wil	h 8600) Nos. of pla	ants in current Monso	con i.e. 2010.	ntation	
		Previously the s	ite totally failed which had been ig it was observed that the site	e selection was v	very p	oor & only f	ew patches were out	served for pid	()(Grioth	
		Only very few O	d planted plants were observe			11.16.4	Jantation site			
		 Dense broàd lea 	aved vegetation & mature crim	Cyczas		the up of fo	ilure carried out Was	s observed da	imaged.	
		Free grazing wa	is noticed in the plantation site	e due to writch t	ne Dea moch	ung up on ic as as well a	s along the nallah on	n lower side.		
	4	 Dense broad leaved vegetation & mature Chir vegetation was observed in the plantation site. Dense broad leaved vegetation & mature Chir vegetation was observed in the plantation site. Free grazing was noticed in the plantation site due to which the beating up of failure carried out was observed damaged. Empty patches were observed in the plantation site on upper reaches as well as along the nallah on lower side. Boundary pillars were small in size and were not clearly visible. 								
	3						•.	•		
	ä •	Pits were silled	up and wing walls were dama	ged dde wrawy		••		1	n-madra Vir.	
	<u> </u>		al was not updated.				Y IN SUCH THE		the state of the s	
		C. Suggestions / R	ecommendations	recommended	fhat :-		• • -	whole of the	nlantatior	
	a Fr	om the overall asso	essment of plantation site, it is silure with appropriate local sp	ecies is recomm	nender	i alongwith	extensive sowing in	Whole of the	planation	
] .*	Doundary oillars	s may be eniarded						•	
] .	Eroquant visits	of REO & DEO are recommen	nded.						
	4.	Close liaison w	ith community is recommende	naining plants will be damaged within no time.						
	4 .	a sector a mount h	a controlled otherwise the reli							
	·	Silted up pits m	ay be opened and wing walls	De l'éparca.				•	an an an an	
		Plantation journ	nal may be updated. ment & Rating					<u>ettas ontras (al</u>	A ond sur	
					forem	entioned ob	servations may be ta	aken senousi	y and but	
	4	may be implem	nented for further improvemen	t of plantation s	te.		<u></u>			
	2 – R	<u> </u>				•		\sim	10	
	Ч.		• • •				- «دبوق	()	A	
	4								W	
		$\sim \sim 1$	N COM						Ц.	
	1	$(\Lambda \setminus \Lambda \setminus$						An-		
	ł	((()))			•		Muh	nammad R	ashid	
	1 lb	rahim Khan					Pian	ning Cell		
		eputy Director						W Departr	nent	
j		HRD&M	• *				T LO	W Dopula		
			CTED	Δ.	TT	ESTE	n	¥		
	I	AIIC	STED	~		-0151				
-	-	. 6		1			Λ			
		A	1 officer				el.			
	6	side ional F	orest Unice	Divisior	nal I	Førest	Officer			
		Nu tor	ched Division	Daur Wa	tor/	shed [Division			
	10	Jau	shed Division			1 1 1 1 1 1 1 1 1 1 1 1 1 1 1 1 1 1 1				
		XAbb	allavay	× A	ida/	ttabac	ł			
		· · · · · · · · · · · · · · · · · · ·			-	<u> </u>		-		
l										
						l				
		1. 1.				1				
				•						

a .---

1

billion Iree

.

Plot

No.

1

2

·3

Total

Average

Percentage (%)

PLOTS MONITORING INVENTORY PROFORMA

0

6 :

9:00

3.00

4.64

Total r

plo

69

61

64

194.0

64.6

100.

52

46

155.00

51.67

79.90

Location of Plantation: Talhar. **Division:** Daur Watershed Division Sub Divisio

7.

5 -

17.00

9.

12

30.00

10.00

15.46

. . . .

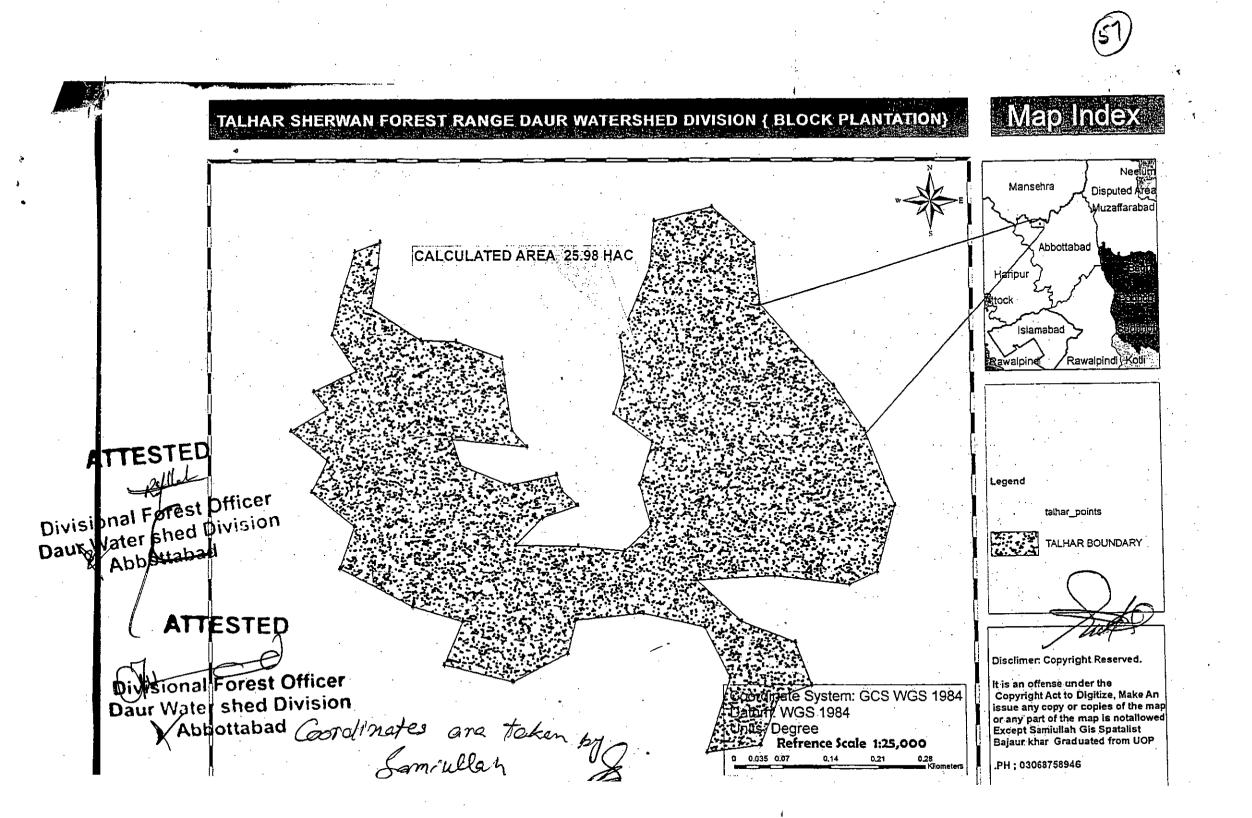
ion/Range:	Sherwan			•
Sowing/ plot		sition and No. of each plot	No. of failed plants/plot	
	Eucalyptus	Chir		
5	. 9	3	57	Ţ.

Survival Percentage: 20.10%

ATTESTED Rullo **Divisional Forest Officer**

Dau Water shed Division Abbottabad

ATTESTED Forest Officer nal ater shed Division Dai Abhottabad



billion free Activity Type:

Corest Division:

Block Plantation Daur Watershed Division Ishtiag Forest Guard

Date of visit: Range:

01-Oc

She:

AUR. NO

lantation	ision:	Daur Watershed Division				Kange:	Sile
	Incharge:	Ishtiag Forest Guard				Date of Plantation:	
ocation:	-	Sandogali. 🗸 🗸					
	rence & Docun	nentation Record	Reported	101	14.	Monitored	.
	S reference coo		X-3211540	Y-11	11310	· · · · · · · · · · · · · · · · · · ·	
	a of Plantation (30 Ha			(5.65 ha shortfa	
	nership status		Private land		munal land		
	eement with Ov	(ner(s) of Land	Yes	No	-	· · · · · · · · · · · · · · · · · · ·	
	p of Plantation a		Yes	No	Updated	Requires updation	
	ntation journal n		Yes	No	Updated	Requires updation	
vii Pre	- activities pho	tegraphs	Yes	No	Updated		
viii Pos	- activities prio	olographs with frequency	Yes	No	Updated		
		oose stone boundary pillars	Yes	No			
	n board affixed	Juse stone boundary plilars	Yes	No	· · ·		·····
			Dodonea, Chi		Eig		<u> </u>
<u>xi Exi</u>	sting natural veg	jetation					·
	lief of the area (%age)	Hilly terrain ha		noderately :	steep slope.	
<u>xiii Fer</u>	ncing		Yes	No			
		ers and Cultural Practices		· · ·			
<u>l Lay</u>	out of the plant	ation	Irregular space	ng du	e to hilly ter	rain.	
li Sai		et (circular plot) = 0.07 ha					
а	Pits dimension		Silted up due	lo hilly	lerrain.	·	<u></u>
b	Pits density			,		<u></u>	<u> </u>
C	Spacing		Irregular.				
d		d	Eucalyptus, C	hir <u>. </u>			
iii Sou	urce & mechani:	sm of watering/irrigated	, Rainwater.		• •		
Iv Ov	erall specie com	position by ratio (in plots)	•			•	
VOV	erall Survival Pe	ercentage (%)	0%				. •
vi Ve	netation through	sowing/dibbling.	-		· · · ·		-
			RFO, DFO.	•			
	narimental Mon						
HierGen	partmental Mon eral Observatio	ons the second second	TRANSPORT OF MARCHINE	154 e.			
H ^{**} Gen	eral Observatio	ons we want the second second	the second s) wkida	r had been		
Hi) Gen Du	eral Observation	ons the plantation, it was obse	the second s	wkida	r had been		
HierGen • Dur to c	eral Observation ring monitoring (complete failure)	ons of the plantation, it was obse in the plantation.	rved that no cho	wkida	r had been		
Hise Gen • Dur to c • A to	eral Observation ring monitoring complete failure otal of 1000 plar	ons <u>istication</u> it was obse of the plantation, it was obse in the plantation. Its would not be available in	whole of the pla	wkida	r had been		
HissiGen • Dur to c • A to • No	eral Observation ring monitoring complete failure otal of 1000 plar beating up had	ons <u>initial information</u> of the plantation, it was obse in the plantation. Its would not be available in been carried out in the plant	whole of the pla	ntatio	r had been n site.		
His Gen • Dur to c • A to • No • The	eral Observation ring monitoring (complete failure otal of 1000 plar beating up had reason of failu	ons <u>isted and an and a second</u> of the plantation, it was obse in the plantation. Its would not be available in been carried out in the plant re of the plantation is lack of	whole of the pla ation site.	ntatio	r had been n site.		
Hist Gen to c A to No The Fre	eral Observation ring monitoring (complete failure otal of 1000 plar beating up had reason of failu e grazing was co	ons <u>isted and and and and and and and and and an</u>	whole of the pla ation site. interest of conc e.	ntatio	r had been n site.		
Hibe Gen to c A to No The Fre Bo	eral Observation ring monitoring of complete failure otal of 1000 plar beating up had reason of failu e grazing was of undary pillars wo	ons with the plantation, it was obse in the plantation. Its would not be available in been carried out in the plant re of the plantation is lack of observed in the plantation sit ere small in size & were not	whole of the pla ation site. interest of conc e. visible.	owkida Intatio erned	r had been n site.		
 Build Gen During During Control Control A transmission of the control Control The control Control Control Free Bore Bore Pitte 	eral Observation ring monitoring of complete failure otal of 1000 plar beating up had reason of failu e grazing was of undary pillars was s were silted up	ons with the plantation, it was obset in the plantation. Its would not be available in been carried out in the plant re of the plantation is lack of observed in the plantation sit ere small in size & were not and wing walls were damag	whole of the pla ation site. interest of conc e. visible.	owkida Intatio erned	r had been n site.		
Hist Gen to c A to No The Fre Bou Pits	eral Observation ring monitoring of complete failure otal of 1000 plar beating up had be reason of failu be grazing was of undary pillars was s were silted up	ons with the plantation, it was obset in the plantation, it was obset in the plantation. Its would not be available in been carried out in the plant re of the plantation is lack of observed in the plantation sit ere small in size & were not and wing walls were damag	whole of the pla ation site. interest of conc e. visible. ed due to hilly te	owkida Intatio erned errain.	r had been n site. officials.	available on the plantati	
Hise Gen to c A ta No The Fre Bou Pits Plat	eral Observation ring monitoring of complete failure otal of 1000 plar beating up had reason of failu e grazing was of undary pillars was s were silted up intation journal vio	ons of the plantation, it was obse in the plantation. Its would not be available in been carried out in the plant re of the plantation is lack of observed in the plantation sit ere small in size & were not and wing walls were damag vas not updated.	whole of the pla ation site. interest of conc e. visible. ed due to hilly te	wkida ntatio erned errain.	r had been n site. officials.		
Hist Gen • Dur to c • A ta • No • The • Fre • Bor • Pits • Pla I.**Sug	eral Observation ring monitoring of complete failure otal of 1000 plar beating up had reason of failu e grazing was of undary pillars was swere silted up intation journal v gestions // Rec	ons of the plantation, it was obse in the plantation. Its would not be available in been carried out in the plant re of the plantation is lack of observed in the plantation sit ere small in size & were not and wing walls were damag vas not updated. ommendations	whole of the pla ation site. interest of conc e. visible, ed due to hilly te	wkida ntatio erned errain.	r had been n site. officials.	available on the plantati	on since A
Hist Gen Dur to c A to No The Bor Pits Pla I. Sug From the Ber	eral Observation ring monitoring of complete failure otal of 1000 plan beating up had reason of failu e grazing was of undary pillars was swere silted up intation journal v gestions // Rec overall assess ating up of failur	ons of the plantation, it was obset in the plantation. Its would not be available in been carried out in the plant re of the plantation is lack of observed in the plantation sit ere small in size & were not and wing walls were damag vas not updated. ommendations ment of plantation site, it is r e with appropriate local spec	whole of the pla ation site. interest of conc e. visible. ed due to hilly te ecommended the cles is recomme	wkida ntatio erned errain.	r had been n site. officials.	available on the plantati	on since A
Hist Gen • Dur to c • A to • No • The • Fre • Bor • Pits • Pla From the • Ber	eral Observation ring monitoring of complete failure otal of 1000 plan beating up had reason of failu e grazing was of undary pillars was swere silted up intation journal v gestions // Rec overall assess ating up of failur	ons of the plantation, it was obset in the plantation. Its would not be available in been carried out in the plant re of the plantation is lack of observed in the plantation sit ere small in size & were not and wing walls were damag vas not updated. ommendations ment of plantation site, it is r e with appropriate local spec	whole of the pla ation site. interest of conc e. visible. ed due to hilly te ecommended the cles is recomme	wkida ntatio erned errain.	r had been n site. officials.	available on the plantati	on since A
Hist Gen Dur to c A tr No Fre Bou Pits Pla I. Sug From the Ber Fre	eral Observation ring monitoring of complete failure otal of 1000 plar beating up had e reason of failu e grazing was of undary pillars was swere silted up intation journal v gestions / Rec e overall assess ating up of failure equent visits of F	ons of the plantation, it was obse in the plantation. Its would not be available in been carried out in the plant re of the plantation is lack of observed in the plantation sit ere small in size & were not and wing walls were damag vas not updated. ommendations ment of plantation site, it is r e with appropriate local spe- RFO & DFO are recommend	whole of the pla ation site. interest of conc e. visible. ed due to hilly te ecommended th cles is recomme ed.	wkida ntatio erned errain.	r had been n site. officials.	available on the plantati	on since A
Hist Gen • Dur to c • A to • No • Fre • Bou • Pits • Pla I.**Sug From the • Bes • Fre • Clc	eral Observation ring monitoring of complete failure otal of 1000 plar beating up had e reason of failu e grazing was of undary pillars was s were silted up intation journal v igestions // Reco e overall assess ating up of failure opuent visits of F pose liaison with of	ons ons with the plantation, it was obset in the plantation. Its would not be available in been carried out in the plant re of the plantation is lack of observed in the plantation sit ere small in size & were not and wing walls were damag was not updated. onmendations ment of plantation site, it is r e with appropriate local spec RFO & DFO are recommend community is recommended.	whole of the pla ation site. interest of conc e. visible. ed due to hilly te ecommended th cles is recomme ed.	wkida ntatio erned errain.	r had been n site. officials.	available on the plantati	on since A
Hist Gen • Dun to c • A ta • No • The • Fre • Bou • Pits • Pla I	eral Observation ring monitoring of complete failure otal of 1000 plan beating up had be reason of failure of failure and any pillars we swere silted up intation journal v ingestions // Reco be overall assess ating up of failure opuent visits of F base liaison with of undary pillars monitored	ons of the plantation, it was obset in the plantation. In the plantation. In the plantation is been carried out in the plant re of the plantation is lack of observed in the plantation sit ere small in size & were not and wing walls were damag vas not updated. In the plantation site, it is r e with appropriate local spec RFO & DFO are recommend community is recommended. ust be enlarged.	whole of the pla ation site. interest of conc e. visible. ed due to hilly te ecommended th cles is recomme ed.	wkida ntatio erned errain.	r had been n site. officials.	available on the plantati	on since A
H Gen Dur to c A to No The Bor Pits Pla I Sig From the Ber Clc Bor Gri	eral Observation ring monitoring of complete failure otal of 1000 plar beating up had e reason of failu e grazing was of undary pillars was s were silted up intation journal v gestions // Reco e overall assess ating up of failure opuent visits of F ose liaison with of undary pillars ma azing must be of	ons of the plantation, it was obse in the plantation. Its would not be available in been carried out in the plant re of the plantation is lack of observed in the plantation sit ere small in size & were not and wing walls were damag vas not updated. ommendations ment of plantation site, it is r e with appropriate local spec RFO & DFO are recommend community is recommended. ust be enlarged. ontrolled.	rved that no cho whole of the pla ation site. interest of conc e. visible. ed due to hilly te ecommended th cles is recomme ed.	wkida ntatio erned errain.	r had been n site. officials.	available on the plantati	on since A
Hist Gen Dur to c A tr No The Fre Bor Pits Pla I. Sig From the Clc Bor Gra Sill	eral Observation ring monitoring of complete failure otal of 1000 plan beating up had be reason of failure of the grazing was of undary pillars was swere silted up antation journal v igestions // Reco be overall assess ating up of failure oquent visits of F ose liaison with of undary pillars ma azing must be of ted up pits may	onside the plantation, it was obset in the plantation, it was obset in the plantation. Its would not be available in been carried out in the plant re of the plantation is lack of observed in the plantation sit ere small in size & were not and wing walls were damag vas not updated. Internet of plantation site, it is r e with appropriate local spect RFO & DFO are recommend community is recommended. ust be enlarged. ontrolled. be opened and wing walls b	rved that no cho whole of the pla ation site. interest of conc e. visible. ed due to hilly te ecommended th cles is recomme ed.	wkida ntatio erned errain.	r had been n site. officials.	available on the plantati	on since A
H Gen Dur to c A to No The Bou Pits Pla L Sig From the Ber Clc Boo Gra Sill	eral Observation ring monitoring of complete failure otal of 1000 plar beating up had e reason of failu e grazing was of undary pillars was s were silted up intation journal v gestions // Reco e overall assess ating up of failur oquent visits of F ose liaison with of undary pillars ma azing must be of ted up pits may	ons with the plantation, it was obset in the plantation, it was obset in the plantation. Its would not be available in been carried out in the plant re of the plantation is lack of observed in the plantation sit ere small in size & were not and wing walls were damag vas not updated. onmendations ment of plantation site, it is r e with appropriate local spect RFO & DFO are recommended community is recommended. ust be enlarged. ontrolled. be opened and wing walls b may be undated.	rved that no cho whole of the pla ation site. interest of conc e. visible. ed due to hilly te ecommended th cles is recomme ed. e repaired.	wkida erned errain. at :- nded	r had been n site. officials. alongwith e	available on the plantati	on since A
Hist Gen Dur to c A to No The Bor Pits Pla Inst Sug From the Ber Clc Bor Gra Sill Pla	eral Observation ring monitoring of complete failure otal of 1000 plan beating up had e reason of failu e grazing was of undary pillars was s were silted up intation journal v igestions // Reco e overall assess ating up of failure opuent visits of F ose liaison with of undary pillars ma azing must be of ted up pils may antation journal in pathon journal in	ons of the plantation, it was obse in the plantation. Its would not be available in been carried out in the plant re of the plantation is lack of observed in the plantation sit ere small in size & were not and wing walls were damag was not updated. onmendations FO & DFO are recommend community is recommended ust be enlarged. ontrolled. be opened and wing walls b may be updated. Int & Rating	rved that no cho whole of the pla ation site. interest of conc e. visible. ed due to hilly te ecommended th cles is recomme ed. e repaired.	wkida erned errain. at :- nded	r had been n site. officials. alongwith e	available on the plantati	on since A
Hist Gen Dur to c A ta No The Fre Bor Pits Pla Ist Sug From the Ber Clc Bor Gra Sill Pla J. Ove	eral Observation ring monitoring of complete failure otal of 1000 plar beating up had e reason of failu- be grazing was of undary pillars was swere silted up intation journal v regestions // Rec e overall assess ating up of failur oquent visits of F ose liaison with of undary pillars ma azing must be of ted up pits may antation journal to crall Assessme e overall result of	ons with the plantation, it was obset in the plantation, it was obset in the plantation. Its would not be available in been carried out in the plant re of the plantation is lack of observed in the plantation sit ere small in size & were not and wing walls were damag vas not updated. onmendations ment of plantation site, it is r e with appropriate local spect RFO & DFO are recommended community is recommended. ust be enlarged. ontrolled. be opened and wing walls b may be undated.	rved that no cho whole of the pla tation site. interest of conce e. visible. ed due to hilly te ecommended th cles is recomme ed. e repaired.	wkida ntatio erned errain. at :- nded	r had been n site. officials. alongwith e	available on the plantati	on since A

Ibrahim Khan **Deputy Director** I&HRD&M

ATTESTED

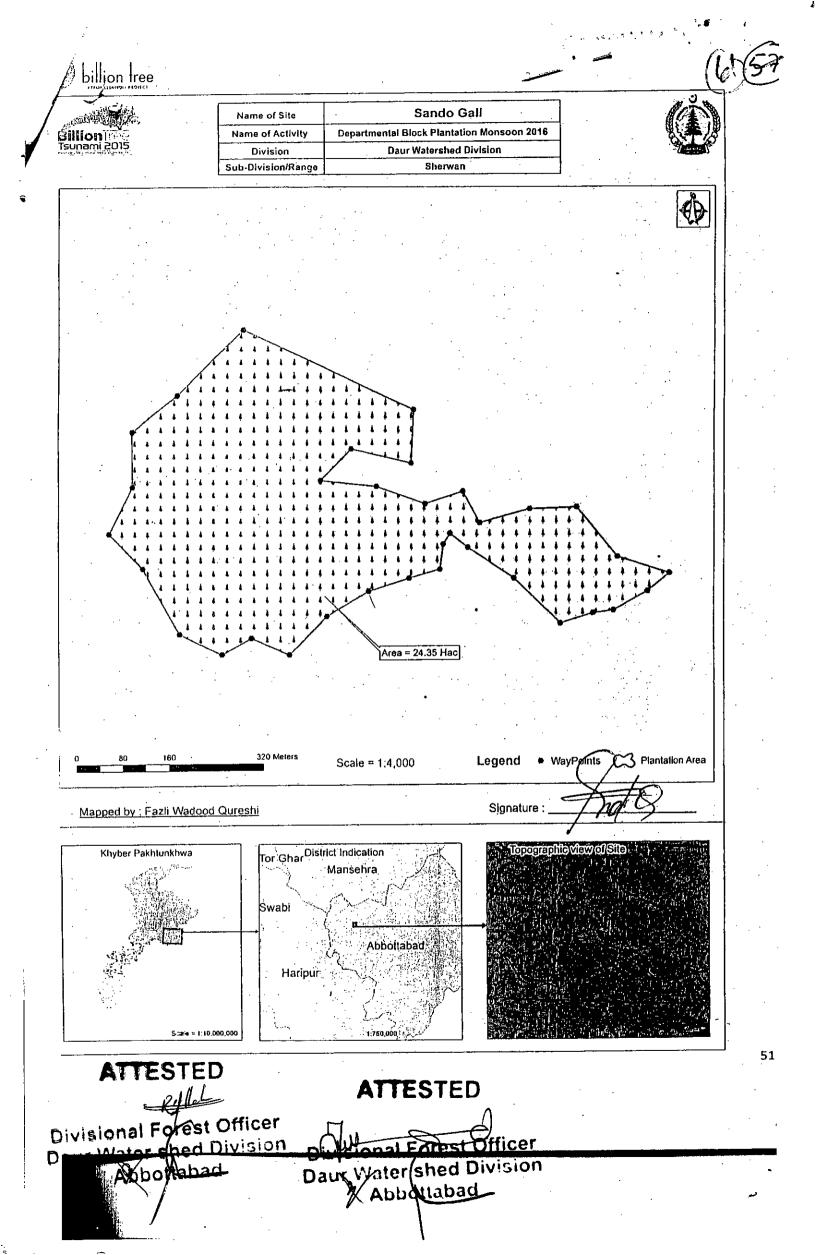
onal Forest Officer Daur Water shed Division Abbattabad

S Muhammad Rasl

Planning Cell FE&W Departmer

Divisional Forest Officer Daux Water shed Division Abbottabad

ATTESTED



1 7/		Reference	e Coord.		Area	Status	s (ha)		- I, Phase ≻II ar nsity/ha=1075	<u></u>			
S.No	Location	X	Y	Phase	Measured	Claimed	Difference	Pits density calculated in field/ha	Shortfall in pits density/ha	Avg. pit density	Main Specie Planted	Survival %age	Condition
1	Sherbai 🔍	7341847	3423490	1 -	27.83	29 -	-1.17	962.0	-113.0	70.25	Eucalyptus	25.27 •	Marat
2	Thana Khurd 🧹	3218742	1109198	1	5.00 ·	22 :	-17.00	924.3	-150.7	67.5	Eucalyptus	17.04	Worst
3	Tootni Thana 🗸	3218610	1110960	11	30.50	31 -	-0.50	758.6	-316.4	55.4	Eucalyptus	53.79	Worst Poor
4	Talhar	73.14416	3422193		25.98	81	-55.02	885.6	-189.4	64.67	Eucalyptus	20.1	Worst .
5	Mangaldara x	7317839	3417589	11	39 14	<i>े</i> 62 🛠	-22.86	883.2	-191.8	64.5	Eucalyptus	46.51	Worst -
- 6	Grammri - I -	7312923	3424081	11	55.32	- 61 🗸	-5.68 4	> 0.0	-1075.0	0		40.31	Worst
⊨-	Pind Kargo	3211050	1112140		45.94	41	4.94	851.7	-223.3	62.2	Eucalyptus	26.37	Worst
8	Thana Kalan -	7315369	3416839		34.98	61 -	-26.02	917.5	-157.5	67	Eucalyptus	42	Worst
10	Jatal Kasakki xt/	7314380	3415657	11	2161)		-35.39	0.0	-1075.0	0		-(0)	Worst
11	Sandogali 🔺 🗸		1111310		24.35	-30 🔍		0.0	-1075.0	0	-		Worst
12	Habibabad - I	3217160	1110980	_ 11	58.68	67	-8.32	928.8	-146.2	67.83	Eucalyptus	51.84	Poor
13	Habibabad - I	3206110	1110060	11	43.66	48 🗸	-4.34	838.1	-236.9	61.2 ·	Eùcalyptus	60.46	Average
14	Kaien - I	3207130	1111140		48.56	25 -	23.56	824.4	-250.6	60.2	Eucalyptus	16.6	Worst
15	Kaien - II	3213080	1112930		20.40	24 .	-3.60	859.3	-215.7	62.75	Eucalyptus	32.67	Worst
16	Grammri - II	3212490 7311755	1112590		45.50	50, -	_4.50	780.5	-294.5	57	Eucalyptus	17,89	Worst
17	Binoora	3215410	3422632		25.81	29 :	-3,19	977.7	-97.3	- 71.4 -	Eucalyptus	51.54	Poor
A	1.1	7310341	1106620		104.62	100 -	4.62	1068.1	-6.9	78	Eucalyptus,	76.23	Good .
19	Todomaira	7309099	3412513	111	61.26	100 ·	-38.74	939.4	-135.6	68.6	Eucalyptus	32.36	Worst
20	0.1	3211380	3414561		19.71	65	-45.29	1086.3	11.3.	79.33 [°]	Eucalyptus	56	Poor
21	Kumaran	3211380	1108560	111	27.60,	<u>50 ×</u>	-22.40	0.0	-1075.0	0	-	0 、	Worst
22	Pend	3206740	1111950		20.25	25	4.75	788.8	286.2	- 57.6	Eucalyptus	21.88	Worst
		0200740	1111550		61.18 v 846.89	255	36,18	788.8	-286.2	57.6	Eucalyptus	18.5	Worst

846.89 1082 -235.11

1070

-+ · . Z₂

ATTESTED

ġ,

Divisional Forest Officer Daux Water shed Division Abbottabad Divisional Forest Officer Daur Water shed Division Abbottabad

ATTESTED

.* . .

	100
•	



Billion Tree Tsunami Afforestation Project

Block Plantation tivity Type:

13.536-6

Daur Watershed Division rest Division: Talhar Block Plantation cation:

Date of visit: / 24/ 04/ 2019 Forest Sub Division/Range: Sherwan Date of Plantation: Monsoon 2016

			1054		
tation in-charge: Gulzar Ahmad shah forest guard			ation=1254	<u>m</u>	Remarks
Reference and documentation/record	Reported	Monito			Nemai Ka
GPS reference coordinates	<u> </u>	X=3216	6461,Y=111	6252	
Area of plantation	81ha	25.18ha	area measu	red by GIS team	······································
Ownership status	Private land	Commu	inal land		
Agreement with Owner(s) of Land	Yes	No			<u> </u>
Map of plantation area	Yes	No	Updated	Requires updation	
Plantation journal maintenance	Yes	No	Updated	Requires updation	
Plantation journal mantenance	Yes	No	Updated	Requires updation	
Pre activities photographs Post activities photographs with frequency	Yes	No	Updated	Requires updation	· · · · · · · · · · · · · · · · ·
Demarcation with loose stone boundary pillars	Yes	No	· · · · ·	·	
Demarcation with loose stone boundary prime	Yes	No	<u> </u>		
Sign boards affixed Existing natural vegetation	Anar, Injeer, (<u>Chir and C</u>	lea were ol	oserved	
Relief of the area (%age)	Gentle as we	ll as steep	slope were	observed	
Technical parameters and cultural practices					
Technical parameters and curtural present	No Proper la	yout has b	been carried	out	
Layout of the plantation					
Sample Plot 15 meter (circular Plot)	Silted up at	the time of	f Monitorin	g	
a. Pits dimension	Dis demaitures	une 60 and	the require	ed was 76	
b Pits density	Pit density v	3 and 10x	11 feet space	ing were observed	
c Spacing	Tucolombus	and Chir			<u> </u>
d Species planted	Eucaryptus	Snatha and	d Phulai we	re observed	
Constructed by seed species	Rain	Juliu all		· · · · · · · · · · · · · · · · · · ·	[_]
- Quering and mechanism of Watering/Ingation_	Eucalyptus a	and Chir			
Overall Species composition of the plantation	Eucarypros	uno en-			
/· · ·	Eucalyptus	80% Ch	ir 20%		
Overall Species composition by ratio :	54-59% wi	th Sowing			
i Overall Survival %age	DFO and S	SDEO con	icerned		
Monitored By	and the second				
Contractions and Suggestions	-1	n of Anar	Injeer Chir	and Olea were observed	•
General Observations and Suggestions is plantation area was raised in Monsoon 2017, natury ry grasses was observed in the plantation area, so fill ry grasses was observed in the plantation area, so fill	ina regeneration	neasures s	hould be ad	opted in order to protec	t į
ry grasses was observed in the plantation area, so in	Wild hoar dan	nage was i	noticed in the	he plantation area. Fresh	1

the plantation area from fire damage. Porcupine and Wild boar damage was beat up was noticed in the plantation area. Soil condition was good and productive. Grazing was observed in the plantation area. In the past no attention was given to this plantation area due to which plantation area was failed. At start of the plantation was good but at the middle and end large scale failure was noticed. Similarly_at_start. spacing was good but at the end of the plantation spacing was more than 10x10 feet. Average pit density of the plantation is 69 instead of 76, so as per calculation 7000 number of plants are deficient, it is therefore suggested to

dig out more pits with in plantation area in order to cover total number of plants in the plantation area. Beating up of failure by using Chir specie through employed chowkidar and seed sowing of Shisham, Phulai and Chir is also suggested in the plantation area. It is also suggested to complete plantation journals and erect sign board at start of the plantation area. It is also suggested that DFO/SDFO should pay regular visit to this plantation area for more improvement. It is also suggested to use shifted and sound planting stock in restocking of plantation area. All the above observations and suggestions have been shared with present SDFO and his field staff for

implementation in the field.

Overall condition of the plantation was Average at the time of monitoring and efforts of the field staff are required to improve this plantation area.

25

Senior Planning Officer Billion Tree Afforestation Proj

d Division

ATTESTED Divisional Forest Officer Daux Water shed Division Abbottahad

ATTESTED

Water she

Abbattabed

PLOTS MONITORING INVENTORY PROFORMA

Location of Plantation: Talhar Block Plantation

Forest Division: Daur Watershed Division

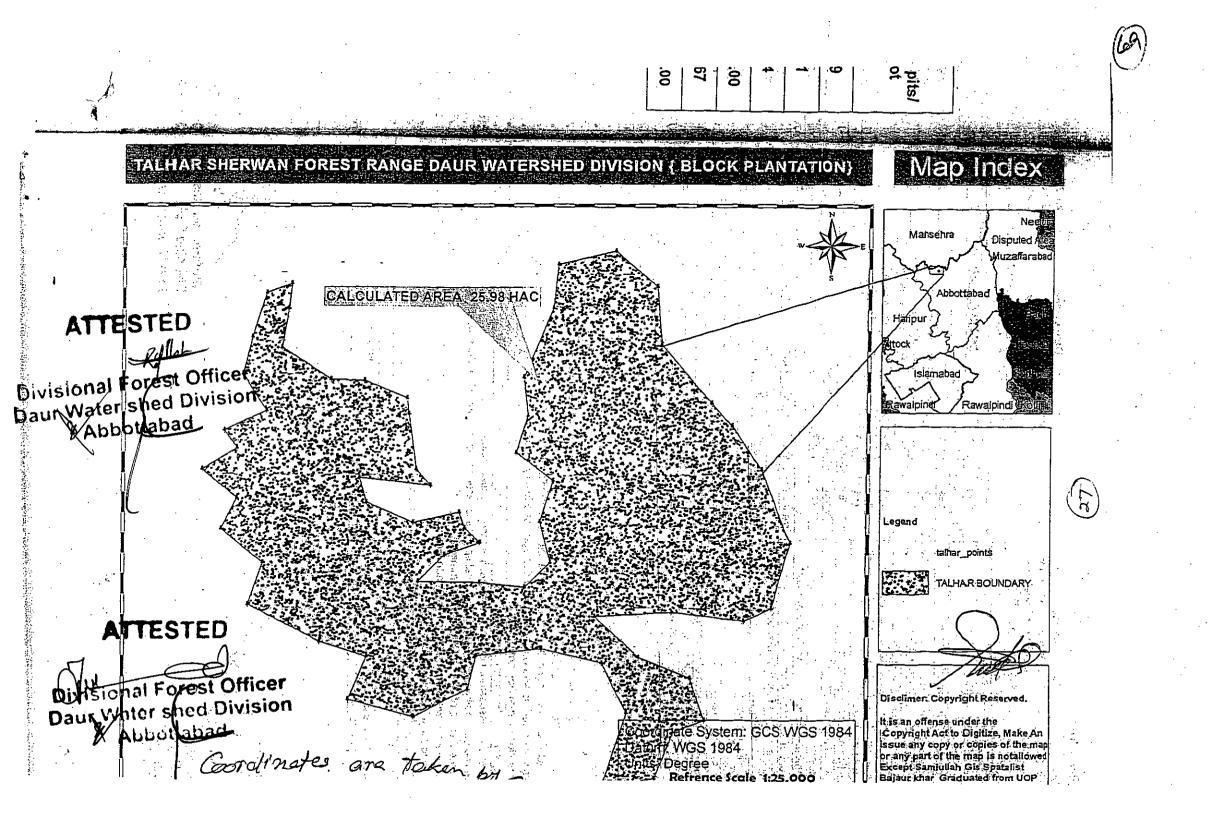
Sub Division/Range: Sherwan Watershed Range

· ·		Spe	cles Co	mpositi	on in e	ach plò	t .	Sow	No. of failed	Total pits/p
Plot No	•	Eucalypt us	Chir	Robinia	Shisham	lple lple	Phulai	plot	plants/ plot	ot
1.	•	33	10	•	-	-		7	23	- 73
2		· 17	9	-	-		- .	8	29	63
3	· .	31	7	-	- . · .		•	5	31	74
4		27	3					9	28	67
· · ·	Total	108	29		•	•	•	29, .	111	277
	%age	38.98%	10.4 6%				•	10.4 6%	40.07%	•
	Averages	27	7		•			• 7	28	\69
<u> </u>		S	urviv	ial Ra	te=5	9.9%	with	Sowi	ng	

ATTESTED Divisional Forest Officer Daux Water shed Division Abbottabad

ATTESTED

Divisional Forest Officer Daur Water shed Division Abbottabad



جناب عزت مآب چیف کنرویٹر صاحب نادرن فار ريجن االبيث آباد

<u>بوساطت: - DFO صاحب دوڑ دائر شبڈ ڈویژن ایپ آباد</u> عنوان: - بحوالہ آفس آرڈر 18 مور تھا پیٹ آباد 2020-03-19 کنر ویٹر دائر شیڈ سرکل ایپ آباد

جناب والا! لكوائي بوداجات كي تفصيل درج ذيل ي-

رقم ريكورا يبل	کې رقبه ۱	Comunation	ر قبه بیس کمی	رقبه ی ^{مان} ژ اشده	راقبه جإرج شده	نا م رقبه	تببر بتكار
· · ·		PCI : 5%					
1007167/-	50.97	4.05	55.02	25.98	181	باجلة	1
85000/-	4.15	1.50	6.65	24.35	· ½130	-ندوقل	2
R. Part			مرجعه و محمد بالمرجع المرجع مرجعه المرجع		, ,	- Li Kilk	ز که ماله

مديوره بالاكاري مسلك بزلي .

عاليجاه :- نبهايت موديا بندكز ارشات مندرجه ذيل پيش خدمت بين-

1- رقبہ تلهار بی تحد دسم فارسٹ گارڈ نے لگوایا تھا، تخذیار عالم پودے لا کر دیتار ہا اور ساتھ پودا جات، اور کام کی حالت اور مزدوران کی تعداد چیک کرتار ہا ای طرح رتی آفیسر صاحب بھی ایپ پر وگرام کے مطابق اس کا کام چالت اور مزدوران کی تعداد چیک کرتار ہا ای طرح رتی آفیسر صاحب بھی ایپ پر وگرام کے مطابق اس کا کام چیک کرتار ہا تی طرح رتی آفیسر صاحب بھی ایپ پر وگرام کے مطابق اس کا کام چیک کرتار ہا تی طرح رتی آفیسر صاحب بھی ایپ پر وگرام کے مطابق اس کا کام چیک کرتار ہا تی طرح رتی آفیسر صاحب بھی ایپ پر وگرام کے مطابق اس کا کام چیک کرتار ہا تی طرح رتی آفیسر صاحب بھی ایپ پر وگرام کے مطابق اس کا کام چیک کرتار ہا دی کرتار ہا تی طرح رتی آفیسر صاحب بھی ایپ پر وگرام کے مطابق اس کا کام چیک کرتار ہا در ہو کی مالی کام کی ندید چیک آپ کرنا منصود جاوز دفتر رتی ہے جارت ریون مسٹرول چیک کی حاسمت کی جارت میں ہے۔ دولا دی جارت رہ کی حاسمت کی جارت کی خار کی کی جارت کی جارت کی جارت کی خار کی کر خار کی خار ہے گر کی جارت کی جارت کی جارت کی جارت کی جارت کی جارت کی خار ہو ہی کی جارت کی خارج کی خارج کی خارج کی جارت کی خارج حکم خارج کی خارج ک

ATTESTED

Daur Water shed Division

nal Forest Offic

ATTESTED Divisional Forest Officer Daux Water shed Division Abbotabad

اریں پی الکارٹی ہوا میں نے کہا میں نے نہ کام کیااور نہ ہی جھے علم ہے کہ ہیر قبہ کہاں ہے میں دستخط ہیں کر سکتا آپ پر بلاک آفیسر تندیار عالم اور شبیر احمد صاحب RO بچھ پر برہم ہوئے اور کہا کہ میں RO ہوں میں تنہیں تنز ہوں کہ دینے ذاکر دو چارج بھی آپ کواس ہی رقبہ کا دے دوں گا بس ماتحت کیا کر سکتا ہے ہیں نے دینچند کردیتے سیمبرا 3- سندوكلى رقبها سرفه كاانچارج خان افسر فار رگار ذينها - جمله رقبه خان افسر في لگايا مخنيار عالم في يودا جات بَهُ بِحافِ ادر شبیراحمد RO صاحب دونوں وفقافو فقاچیک کرتے رہے ان ہی کی ذمہ داری تھی کہ رقبہ میں جو بھی کی پینی ہوئی یہ ہی لوگ ذمہ داریں ادر جواب دے سکتے ہیں۔مسٹرول بابت سندوگلی اور چارن ریورٹ طلب *کر ک*ے ر بکارڈ چیک کیا جا سکتا ہے کہ ذمہ دارکون ٹیں۔عالیجاہ سائل ایک غریب ملازم ہے جب کوئی مشکل آتی ہے تو میرا نام ديدياجا تاب حالانكه بين ب^وضور، ول <u>جم</u>ر بري الزمة قرارد بركرريكوري مت معاف فرمايا جائب مىن ئىن نوازش _توگى المرقوم:<u>23-1</u>2 Acut عبدالغنى فارست كاردي مم م شبيروان واثر شيذرينج ATTESTED ATTESTED Divisional Forest Officer Davy Water shed Division Daur Water shed Division Abboutabad Abbottabad

• .	AZHAR ALI KAH SHIEF CONSERVATOR OF FORESTS Northern Forest Region-II	2 099 という 2 099	e Forest Offices 02-9310410 02-9310343 <u>ccfnorth@gmail.com</u>	ure-X
	No/GE	dated Abbottab	pad the/ / /2021	

Conservator of Forests , Watershed Management Circle Abboltabad

Subject

APPEAL ON OFFICE ORDER NO.12,15,17 & 18 DATED 19.3.2020 ISSUED BY CONSERVATOR OF FORESTS WATERSHED MANAGEMENT CIRCLE ABBOTTABAD.

Memo:

Ref: your letter No.2895/E, dated 30/11/2020.

The following Forest Guard were called and heard in person on 4/1/2021 in the office of \sim undersigned.

During personal hearing they could not provide any cogent proof in support of their appeal, hence the appeals preferred by them are hereby rejected in the best interest of Govt: exchequer

- 1- Mr. Gulzar Ahmad Shah Forest Guard (File page 1 to 117)
- 2- Mr. Ishtiq Ahmad Forest Guard (File page 1 to 109) & P M-1067)
- 3- Mr Dost Muhammad Forest Guard (file page 1 to 95)
- 4- Mr.Abdul Ghani Forest Guard (file page 1 to 103)

The enquiry files received with your above cited letter are returned herewith in original for record and further necessary action in your office.

Inserval or of Forests Chiel Norther Forest Relaion-II

Conservator of Forests

Officer

(Divisio)

ATTESTEMOLIAbady

sional Forest

Watershed Maragement Circle

Encl:As Above

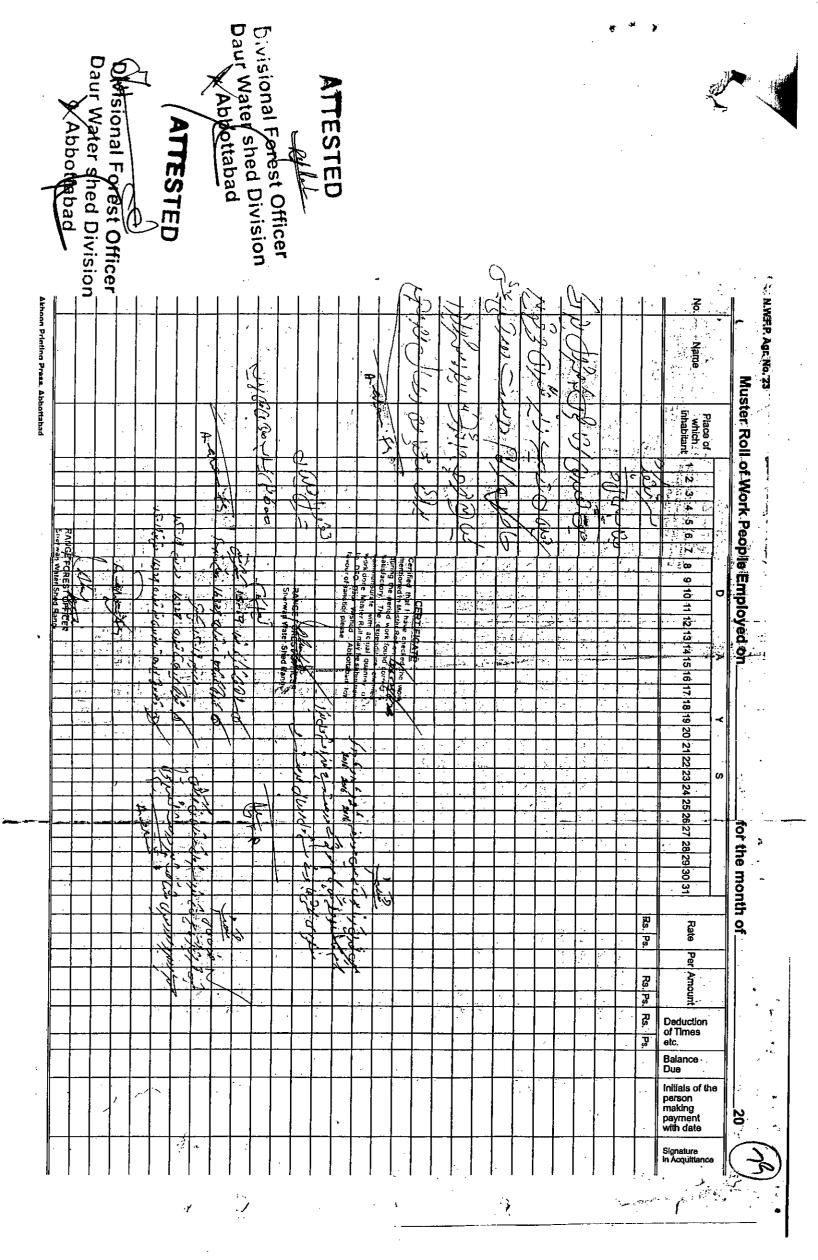
I durchers be

Abbottabad the 13 /01/2021. No. 3775 /E dated Copy incontinuation of CCF-II office letter No. 5166-67/E dated 29.12.2020 and this office letter_No. 3578/E dated 01.01.2021 forwarded to Divisional Forest Officer, Datir Watershed Division Abbottabad for information and further necessary action. He is directed to recover the amount of penalty from official avisional For concerned and remit into Govt, treasury and intimate the outcome to this office (* R. 150 89 for necessary action and record. Date 18 ligter light i

ESTED

•		¢ ¹ * ")	
			ANNEXURE - XY
بر مرابعة ال	N.W.F.P. Agr, No. 23		K 61 2076
Lieve	Muster Roll of Work Perpie Employed on	the month of	F - 06/20% (1) 1
J. A.	RANGE FORES/ADD/RCER D/ A Sherven Water Stor Add Se	/Y S 15-19 15-13	
A.	No: Name which which	5 16 17 18 19 20 21 22 23 24 25 26 27 28 29 30 31	
``		CIVISIONAL PC DUAR WATER	
*	10	L'O'By per	Arts Ps. Real Arts
÷	2 11 million 11 XXXXXXXXXXXXXXXXXXXXXXXXXXXXXXXXXX		1 Cont
۳ ۱ ۲	<u> </u>		Sond An
	xxxxxxxxxxxxxxxxxxxxxxxxxxxxxxxx		
<u> </u>	1 x x x x x x x x x x x x x x x x x x x	××××××××××××××××××××××××××××××××××××××	4586
	Z CULL // XXXXXXXXXXXXXXXXXXXXXXXXXXXXXXXXX	×××××××××××××××××××	oor A
			3 000
8	Circu in inity XXXXXXXXXXXXXXXXXXXXXXXXXXXXXXXXXXXX	XXXXXXXXXXXXXXXXXXXXXXXXXXXXXXXXXXXXXX	
	Here and a xxxx x x x x x x x x x x x x x x x x	XXXXXXXXXXXXXXXXXXXXXXXXXXXXXXXXXXXXXX	500
	XXXXXXXXXXXXXXXXXXXXXXXXXXXXXXXXXXXXXX		15-6
			Be 12
ATTESTED 14	Heiter 4 XXXXXXXXXXXXXXXXXXXXXXXXXXXXXXXXXXX		
All Lord K	15 15 1 × ×××××××××××××××××××××××××××××	XXXXXXXXXXXXXXXXXXXXXXXXXXXXXXXXXXXXXX	See Ar
effet I	<u> </u>	××××××××××××××××××××××××××××××××××××××	500
Evisional Forest Officer	Elected and the second se	XXXXXXXXXXXXXXXXXXXXXXXXXXXXXXXXXXXXXX	
Abbortabad 2	- A STAR STAR A STAR A STAR A STAR	XXXXXXXXXXXXXXXXXXXXXXXXXXXXXXXXXXXXXX	Service Lass 8
	The first of XXXXXXXXXXXXXXXXXXXXXXXXXXXXXXXXXXX		
		<u> </u>	Daur Wiched Division
ATTESTED *		1 1 1 1 2 2 1 2 1 2 1 2 1 2 1 2 1 2 1 2	Pozzel PAN
d			
Divisional Forest Officer			al that the sun D.S. 3 report
Divisional Forest Officer Daur Water shed Division Abbottabad			despire & top me on calent proster
Abbohabad			
			RANGE DARGE STELLER

į



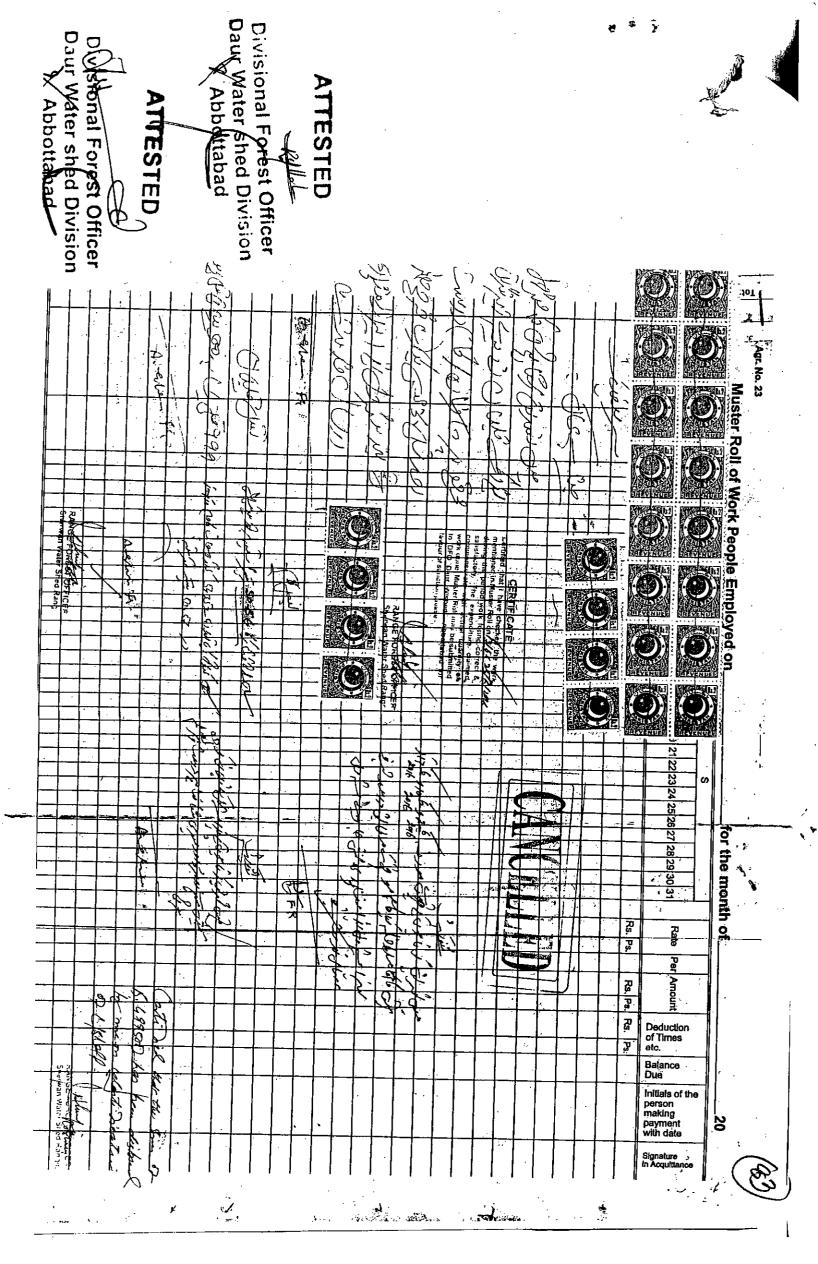
Jud	1.2	Ju 3	🦯 Mus	ter Rol	10	E W	ork	Pe	òpi	e E	mp	loy	ed	on	7	U.	2.2	1987	<u>Z</u>	<u>_</u> 3	<u>_</u>	for (ہ the		int	₩ <u>2</u> h of	<u>_</u>	śź					سر / 20	
، مرجعته		$\overline{\mathbf{N}}$		Sherwan Wa	aler S	ned R	larig.				D	/		, A		ag S	ι Υ	Ŧ	8 <u>.</u>	3			<u> </u>	se (1	Ches.	15	35	-15		<u>.</u>	6	7 0	N	
	No.	Na	me -	Place of which inhabitant		¥.		5 6			H		A			1			·		1/2			Π	7		24	-/6	nojunt	다. Se tou		5	<u>_</u>	tiance
	میرکار	Sug	ولريت	inhabitant		23	,		11	89	101	1112		14 15	161	17 18	192	20 21	22 2	3 24	25 26 V.	27 2	8 29	30 3	1		GIÓNAI	FORE	şfqfy	ang F				Acqui
•	/ 2			- if					╞┼			+	┢┼			+-	┼┼	═┼╼		┿		┝─┼─	+		n	Rsi	<u>i de</u>	eòfre				1991 – 1 97	<u>.</u>	±00.⊆
÷.	7	12	فيرمقان	تيهما ر	<u>ب</u>	× ?	رک ا	××	너	<u></u>	x,		5	××	×.		Þ	×× ××	xx		<u> </u> X _	XX		<u>_</u> -	30	ار ا		+	ls.lgs.	RSN		1 at		
		ر المد مع المد مع	1000	<u></u>	×	<u>×</u>	/ 첫	곍`	붌	≿≯	Х Х	승숫	놨	žĚ	¥	쵔충	<u></u> ξ	× X X X	₹¥	X		XX	냜츳	×-	30	10	od.	-[4	Ser			-455		
	-Z	<u>عمر زرا</u> یت مقدر (ار و سفر ار قریم	4	Ŕ	XX	(文	× ×	X	XX	춨	t₹										\sim	ŚŻ	<u> </u>	12	<u>}</u> /	<u> </u>	-Ĥ	500		2-1-1	190	<u> </u>	
• •	-2	ا <u>م المعلم</u> لعربيان	م ویک من مرب محمد ک		X	хÿ	위켓	X X X X X X	X	≱ X								$\langle X \\ \langle X $				Ď	1X IS	X-		K-	/	- <u> </u> [-	5000					A
	-9	<u>من م</u>	معرزی۔ دن	<i>11</i> <i>11</i> ·	×	X	것	÷,	闵	۶÷	郄	\$ X	凶	ΧĶ	×	ŧĘ	¥	×× ×× ××	XX	12	хQ	ΧĘ	Ϋ́Θ.	Ø -	12	K,	k-	- ;	300				Ś	
_	 /	مدر مسرالرد ق	مدرین کند عبدالا اسه	4 .	X	<u>×</u> ,2	1X	XX	贷	쵰숫	<u></u> ;	치옷	贷		諁	놨춫		<u>⊀ ×</u> × ×	XX	X	XX	XX	XX	ž -	2	¥-A	x			<u> </u>			10. 	
1 -		معين	لوزن لوزنس	11.	検	ΧŞ	ا کرا	کا ک	凶	ᄿ	XX	₹₹	H	¥₹	쑸	XX	X	XX XX XX XX	X X X	놼	<u> 종</u>	<u>≻ </u> × [2	<u> </u>	<u>@</u> -	29	<u>}</u> 4	<u>k</u> .	<u> </u>	the t	_				
		فتتأت	مرزنی مرزنی در ا	ما روى د	K	×× ×>	泛	쵔	⇒	신것	 ЗЗ		×.	R	X	₹ E	눥	ΧÐ	XØ	<u></u> β	ž.			<u>ڳ</u>	72	K.A		-43	So a		1			N.C.
		سانی کا حالہ			×	XX		치×	送	č iž	Ϋ́	7 .	X	뉚ᄎ	Χ.	₹ ₹	¥!	X X X X	XX			XX	Q	Жľ-	12	ţ l	4	-44						<u>×</u>
	13	كهرقال	<u>سن</u> م <i>با عل</i> خلا ب ما مراد میدی	4	×	XX	ð	췱쳧	췴	X X B	کر ک	<u>< </u> < -		쒉쏮	숤	쑔) }	žX	쑭걏	X	XX	Ø	١X	<u>Ş</u> -	2		<u>v</u> .	12			-			<u>تر</u>
	27	میں ہر میں سر	مط ^{عر} فت سنت رز	4	12	<u>× ×</u>			眷	× X	XX		Щ	ť	Юþ	Ч×	 × ₽	4 4	ר	¥×ŀ	X X X X	XX	Ø	0 -	123			<u> </u>		1.				
	<u>.</u>	مدا لألا	ا <u>ر د</u>	- 4 - 1/	f	29	<u>}</u>		귀	<u>x x</u> v v	× >				X		الكار	<u> 위치</u>			<u> </u>	×XX	(\times)	<u>× -</u>	130			_!_	000	7		A 10		
		1013		4		$\frac{2}{\sqrt{2}}$	ار اً،		Ĥ						FF		r r	11	$\frac{1}{2}$	$\frac{p}{r}$	<u>}</u>			$\frac{X}{a}$	-31	-			200	14			A	
	24	1	. th	8510	X	$\frac{1}{\sqrt{x}}$		<u>× ×</u>		ЧX	\times	$\langle \Sigma \rangle$				XX	L¥2	시지	¥ř.	Υ	시스	<u>XIX</u>	X		20	4		14	\$20					
	28	<u>م</u> ن ا	مر ب ارت	<u>u</u>	1			$\frac{\gamma}{1}$	습		× × × ×					x X	P		XX	ΥĘ		<u>4</u> <	$ \times $	0H-	-p3			1/2	P	100 - 100 100 - 100 100 - 100				
	26	يامر بمامر	رقيل		Ń					XX			×μ		X	XX	$\frac{x}{x}$				X A	XX IE		<u> </u>	180	14	<u>/ </u>	<u> </u>	200			-		
	2.7	<u>, s</u>			$\overline{\mathbf{x}}$	XX				笐		ĬĂ	\sim		\mathbb{X}				XX		기지		Æ	<u>X</u> -	28	-4	<u> </u>	44	11	<u>s</u> t				100 million
	-17	شها وربرز	ويلر امرا سم	- <u>6 6 - 10 - 1</u>	X	7.			1		$\hat{\boldsymbol{\mathcal{F}}}$			\leq	\square	$\frac{x}{x}$	<u> P</u> E	219		<u>K</u>		×ſ		4-	122	-4	4-	14	90 6					
	24	11.00	مير بير م رفي در	 4	Ż	Ĵ,	ارا		2		$\frac{\gamma}{\gamma}$	Ľ	ť			<u> </u>			$\frac{1}{2}$	<u>P</u>	H		10		28		+	12	<u>v or</u>					
	24	NIL	ر بيور	4	IJ		1, t		$\langle \cdot \rangle$		Ž				1×P		КP			1XP					1-8			14	10/1			<u></u>		
	31	متنثو		311	X	$\frac{1}{2}$	17	×10			<u>XX</u> NN	UX / N			КĽ Г	시즈	×Γ,	시 시 시	₹₹	\mathbb{X}^2	났			$\frac{1}{\sqrt{2}}$	<u>136</u>		7	- <u>1/5</u>	200					
.e:	72	ر شيران	برسف	4	Ĺ	Ĵ,			貧	$\frac{1}{\sqrt{2}}$		1	Ø.		<u>F</u>		đ			2		<u>î:</u>	$\overset{\wedge}{\bigcirc}$		2		<u>/ -</u>	44	₽₹					
	33	بر ارش	202	17	Z	2																	X		14	-4	4	-//3	400	1			*	
	34	<u>- 10</u>	<u></u>	بالترونيان	X	XØ	<u>T</u>	<u>~</u> ~~	ر <u>ایمر</u> مرام		22	S X X			×. ×,×		x x>						X	Ă	20	$ \downarrow \downarrow$	Z	1/20		-444	abzod	Locs NU	1287	00/2
	3(7	افتر /	BUG		×	× ~		ĴĴ	A A		X					\mathcal{H}	H.)	$\frac{\gamma}{x}$	<u> </u>			냵	<u> </u>	00	╞┤				Ruper		locs NU	mello	ine their
r	J.J.	<u>و سرم</u> بو ارتر	رقىق	تاريك	1	x x			X		7			\mathcal{T}						*	E O			×- &-	30	171	<u> </u>					in Web	n) a (hiles -
n		<u> </u>	رىيى.	/ br^	Ē	Ħ	Ħ	Ħ	극	¥,Ä	$\frac{2}{1}$	刣	A A	Ê		20		쀠놱			백	귀벌			19			<u> Z</u>			e D.	n web I∋≊€B	ed Div	ninio A (Altar
••					17	$\frac{1}{2}$			13513		363 1	67	233		333	433	323	<u>42/</u>	1931 1211	324	* <u> </u> 32- (2930 1. 1.		24- 5	99	<u>44</u>		49						
	·			· .	13	*	취카	2 0		**	4-		-	**	4	칠칠	1		<u> </u>	3	\		 		101	ŀ ¦	+			39	197 <u>8</u> 1		1	<u>CON</u>

ATTESTED

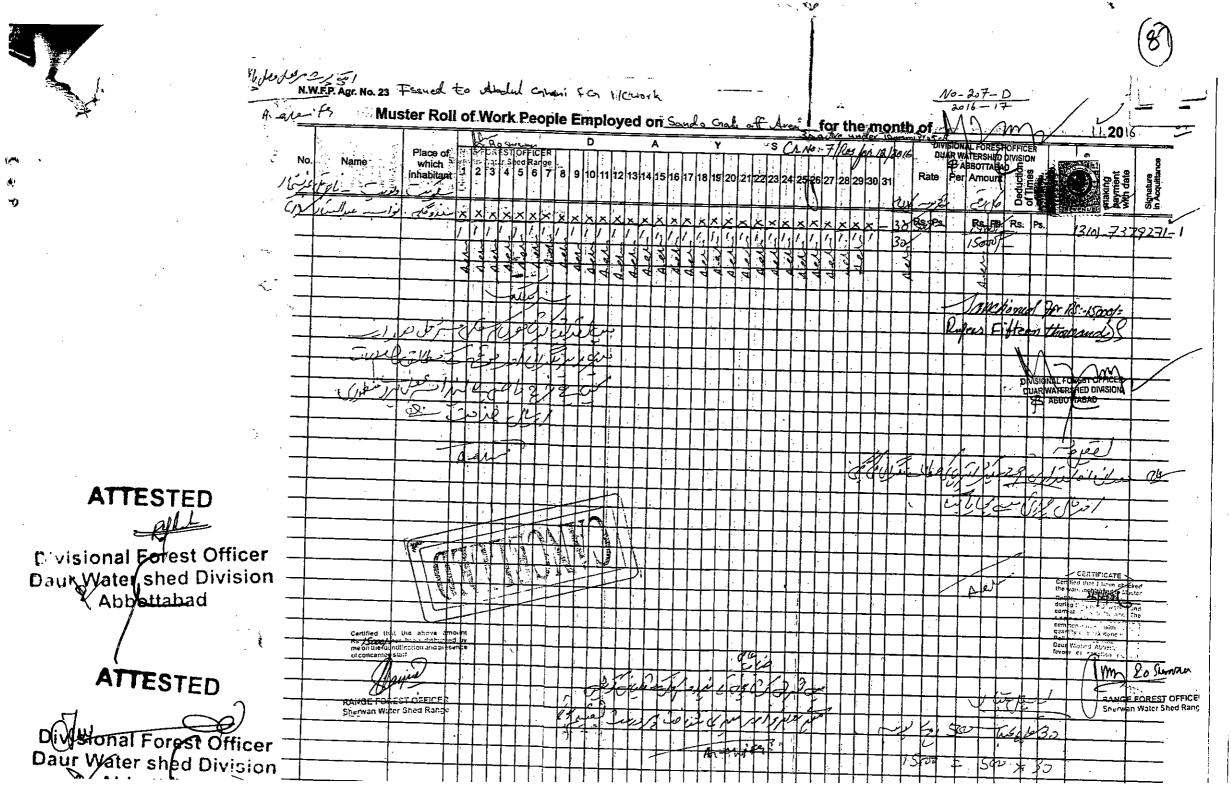
Divisional Forest Officer Daur Water shed Division Abbottabad

ATTESTED

Divisional Forest Officer Daur Water shed Division Abbottapad (4)



										<i>ب</i> نار ک		-	·				*	
										1								(25)
,	WED An No. Co. /Sec.	to Delal	que por		- 	· · <u> </u>							······		<u> </u>		6	
A survey	W.F.P. Agr. No. 23 / Small	1/c work	lork Dec			t ain a			a .		а. 	Cor) - Fo	0 101	2011) (
	- Indister	Alexer		hie Ci			Non 9	- Callbar Alter				nonų Zim-		1		<u></u>	20/6	
Aredra - No	- RAI Sila D. Name w	nGE FORGADU acaronaly street nich abitant 1 2				ΤŤΤ	UST		ŤЦ	Ţ			-555-2	र्ष	Lo g		ter of the	aug
¢A	inhailige inh	abitant 1 2	3456	7 8 9	10 11 12 1	3 14 15 16	5 17 18 1	9 20 21 22	2 23 24 2	5 26 27	28 29 3	30 37	Relie P	FORESTOR			itials arson aking aymer	Signatur In Acquit
*	- esi						╋						DUAR WATE	R\$HED DUD	sono o s		24543	o c
10 / J.	<u>ز فلرست ما ا</u>										Y 4	14	Ras 1	April Ps	. Rs. P	5.		
	الغيم مريم			<u>x x x</u>										Soul			<u> </u>	
		22	える方			772			777		$\hat{\tau}$	7 2 60	1	30000	╆┼╴	+		
		4 4	1 1 1 1								4=4				† ·	<u> </u>		
_																30		UREVENUED
· · · · · · -			111	444						: .				(Rupers.	histy I	halls an	235	
			111		·	┤┤┨╸	$\left \right $								INW	$D\Delta$		
الم						+ + - + - + - + + - + + - + + + + + +	┼┼┼	┥┥┥							Thear W	Bank	ivisios	
、 —		and Carl	المسرب أير			+	┨╌┠╌┟╴		++-+	+								
-	1001				╺┼┼┼	╋╋	┥┤╌┼╸	┥┼┼┼╸	┼┼┾			┿╂╴				+		
× —	2.202		in the second	ا مر <u>اقع</u> الدارات	┽╀╆	╀┼┼┼	+++	╋╋		┼╍┼╺	┝╌╁╸╁	┼┼╼			╋╍╍╂	┦╌┥		
															┼──┼		1	**
=		# =						14				· .				Link	<u> </u>	
ATTESTED -		4.5.4	(bdei		B . 8 .	مر افر ا	e de	i let	id	ŀ				r	• •	1	" [. p.	
- Reflect			- ruck	Ja I									Jel 1	17	$1/\omega_{\ell}$	للعون	لعراض	
	1 2 2 1 1 1 1 1 1 1 1 1 1 1 1 1 1 1 1 1	م <u>ر</u> کن بید	1-64/1	1 al t								<u> </u>		K1	Lund	10/	مركول ورية	n'in
Civisional Forest Officer	53/31. 124			100	141-10	1901	0			$\left \right $				┤╌╞	<u> </u>			+
L Water shed Division	- 6 6 0 5 5 0	المملح <u>محملاً م</u> المحمد المحمد المركز	2 1 2 2				H						·		Arel	+ 19	,	· ·
Abboltabad	Para a gar	L										╺┼╴╀─			+	<u> </u>		<u> </u>
		74-24									CERT	FICATE			Certifielt	hat Rs 3	2070	
ATT -		فلاذ								ientioned	hard hav	e chesked Rod en 44				11121324	DA turs	
, TICSTED, _	5,5,60						i i		S	atisfacto	γ he s	expension expension	z ⊂lajnies		AVCEL AVE A	R	و چئې	
ATTESTED		RS do	7051 7 50	-	- <u></u>	- - - - - -	┟╷╷╴┊╸			ors done DED D	Master A an <u>n Mata</u> Incluida ai	al alay by en Elino	ubinited "		¶n≡rwa∎ ¥			
Offsional Forestors -	- Ching				, <u>7</u> 2	┝┼┼	┼┼┼	┥┥┥	┝┿┦		unceut la			<u> </u>	<u>↓ </u>			· ·
Daur Water shed Division		<u></u>			╺┼╸┼╶┼╌	$\left \right $	┼┼┾	╘┼┼┼╌	┼╌┼╌┠╌	+	╞╼┠┈╂		1 Ante	Ser .			<u> </u>	<u> </u>
Abbottatian -	- 50 . gr 4		┽╢┼┦	╉╋		┼┼┾	┤╌┨╶┤╸	┿┥┾	┿╋┥			- FAN	E FORE OF	er Rann	╉╌╌┽╴			<u> </u>
	· • 1	r 1	!	1 1 1	1 1 1	1 1 1	111	111	1 - 1 - 1			11	t I I		I ł			ļ. ·



•

7											- A	•									
~ ~~	N.W.F.P. Agr. No. 23 /	ssued to,	Az del	94 ami	En	[]e 14	Mrk.	-		-		G	No: 15	-jkos			<u>No</u> 2016-	<u>08-1</u> -17	2	-	(9
· · ;	P. Mu	ster Roll of V	Nork P	eopl o E	mplo	yed o	ñ lan	te.	Jali	AT by	1.30	forth	م _و ردر . رور عز	onti	1 OT 🦾	<u></u>	Λ		m		15
)	A feel Name	Place of Shi	A SE BORES	TOPFICER Sned Flange 6 7 8 5				Y	, 	22 23 2		¢,		4	Rate	Per		FOREST ERSHED (OTTALIN	OFFICER	eth t	ite
	Property For	inhabitant 2				12 13 14 4	1010		20 21	22 23 2	4 25 26	5 27 28	29 30 :	31			بالمحمد المام منابعة تترس	Deduce 1	etc. Balance Due	Initials persor makin payme	Signatu In Acqu
	1-1-1- i	I II an XY	XXX	x x x >		<u> </u>	x - x - X		××	x x x	(e)×	x x	XX	x 30	RS. Ps			Rs. F		<u>+</u>	
			711	1. 1 5		111				777	1	11		1 30			م مرجعة من			13:01- 7	527/-
· · · · · · · · · · · · · · · · · · ·						$\frac{1}{2}$	4.			5.	1 1 1	1	11				-	The second			-
• • • • •					444		44			24		44	44	4			A A				1
20										<u> </u>									T		
					┢╽╽	·			.		+						15000	·. 1	·		
	+17	FINE			┟╺┟╸┧			.↓			1.0			ainees	onec to	<u>ke</u> r	¥	2150	nt -	only]	
						1.13	c	<u> _</u>			1.			1:		M	26	n	X		
									[]]		1				Divisio	W/F	hed Di	vision			
	+				197	≓. (í	1.11		1:1-2	<u></u>	110		, . .				Alibot				
				-							Ĵ-+ j					[-]			<u> </u>		_
:	- Cintif	ad that the	above									$\left[+ \right]$							<u>. 191</u>	1	
	Hmount	Ks 15000/= hui	een -			: -		440						4				1.17	<u></u>	Part -	<u>:</u>
	and Preser	sy me on the	dept Vin	ilen _		<u>′</u> 	·	┝┼╼		++-	++	╞╌╀╌╂				-+				<u>.</u>	
	UNU Theser	the of Concerne	2 500					╞┼┦	+4		┿┠╸	╞╌┟		<u>.</u>	1.1	20	<u>/ ار م</u>	ن <u>به کر</u>		<u>, , , , , , , , , , , , , , , , , , , </u>	
TESTED		Anise	2		/2	┼┼┤┥			1 Per		┢╌┠╼	┝╌╿╧┦			$\left\{-\right\}$	-					
Pulle		Strefwan Water St	Greaces leg Raitze		16				H	Jul .	} -				<u> </u>	\square	<u>An ful</u>	τ Le	<u> </u>		
- Ng					100	142		44			2.16				<u>├.</u>	┝╼┽		<u></u>	·	<u> </u>	
al Forest Officer						615	30,	أزارنا		5	t			·	·	\vdash		┝╌┯╼╂╸	+		
ter shed Division by sttabad	die			╶┼┽┽╌					r for	ŦŦ	╤┼╴	┝╌┨╌┦			╆╼╌┠──	\vdash	÷	┝───┡─	+	+	<u> .</u>
blattabad							50	1					- -		<u></u> 	┝╶┼		- -			
,~	Jan Cit	ا مس مشيد			CERTIF		T	<u></u>	╞╼╞╸┟		┼╌┼╴	┝╌┠─┼		í			500	: مرابر م مربر			+
	- sindi			Perified in Perificined i Purio tio Satifactory Connensur	at I nave Muster R	cliccided u							╶┼┽		121-		Ť.		-41-3	<u>}</u>	
CESTED C	16000	1.1.1.		atitacibry	The exp	* lound de	clained	<u>, ne</u> 2			` `		╞		1/5			5.80	<u>م</u> ترفيه ا		
	·	ا بر تیفر		to to Day	uster Roll Wisher	may be set	bratted				-		++	•					+	· ·	-
		2 2		Tavor of part	diur piers		· ·						╡┽		<u> </u>	*	-alt		\mathbf{T}	· · · ·	
I Forest Officer	A.el	.Fe				21/14							++			╞╴╞	-12	· · · ·	+		
er shed Division			•	RANG	E FORES	2110FFIC Shed Rary	K .						┇	-			<u> </u>	·			+
er shed Division	·																				

-K Divisional For Daur Water sho Abbetta

12.0 1 Ð

ATTEST

Daur Water sher

J.